4. OTIC Access Gate Diversion Route

Access gates may be used in extreme circumstances to remove entrapped traffic during a mandatory diversion. In the majority of situations only passenger vehicles will use these diversion routes.

Each Access Gate Diversion Route includes the following:

- 1. Route / From / To
- 2. Diversion Turn-By-Turn Directions
- 3. Closure Notes
 - A. LCVs
- 4. Emergency Closure Notification List
 - A. Highway Patrol Post
 - B. DOT District
 - C. DOT TMC
 - D. Affected City/Village
 - E. Affected County Engineer
 - F. Affected County Sheriff
 - G. Affected County EMA
 - H. Affected Township

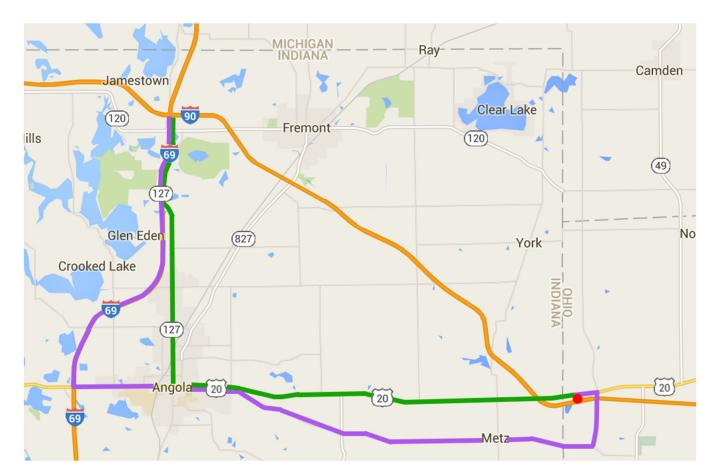
| Access Gate Location | Page |
|---|------|
| MP 0.45 WB - US 20 Access Drive (Locked Manual Gate) | 4-4 |
| MP 16.0 WB - Kunkle MB Access Drive | 4-7 |
| MP 16.0 EB - Kunkle MB | 4-9 |
| MP 20.8 EB - Tiffin River SP Back Gate | 4-12 |
| MP 20.8 WB - Indian Meadow SP Back Gate | 4-15 |
| MP 48.4 EB - Swanton MB | 4-18 |
| MP 48.4 WB - Swanton MB Access Drive | 4-21 |
| MP 49.0 EB - SP 2 (Closed) Back Gate | 4-24 |
| MP 49.0 WB - SP 2 (Closed) Back Gate | 4-26 |
| MP 76.9 EB - Wyandot SP Back Gate | 4-29 |
| MP 76.9 WB - Blue Heron SP Back Gate | 4-32 |
| MP 78.8 EB - S Martin Williston Road Access Drive | 4-35 |
| MP 78.8 WB - S Martin Williston Road Access Drive | 4-38 |
| MP 79.4 EB - Elmore MB Access Drive | 4-41 |
| MP 79.7 WB - Elmore MB | 4-44 |
| MP 93.1 EB - Shannon Road Access Drive (Salt Dome) | 4-47 |
| MP 93.1 WB - Shannon Road Access Drive | 4-50 |
| MP 100.0 EB - Commodore Perry SP Back Gate | 4-52 |
| MP 100.0 WB - Erie Islands SP Back Gate | 4-55 |
| MP 100.7 EB - Fuller Road Access Drive (Locked Manual Gate) | 4-58 |
| MP 100.7 WB - Fuller Drive Access Drive (Locked Manual Gate) | 4-61 |
| MP 106.8 WB - Castalia MB | 4-64 |
| MP 106.9 EB - Castalia MB Access Drive | 4-67 |
| MP 109.4 EB - Portland Road Access Drive | 4-69 |
| MP 109.4 WB - Portland Road Access Drive | 4-71 |
| MP 125.2 WB - Humm Road Access Drive | 4-74 |
| MP 125.3 EB - Humm Road Access Drive | 4-77 |
| MP 126.3 EB - Main Road / Frailey Road Access Drive | 4-80 |
| MP 126.3 WB - Thorpe Road / Frailey Road Access Drive | 4-83 |
| MP 139.5 EB - Vermillion Valley SP Back Gate | 4-86 |
| MP 139.5 WB - Middle Ridge SP Back Gate | 4-88 |
| MP 139.75 WB – Lancer Drive Access Drive (Locked Manual Gate) | 4-91 |

| Access Gate Location (continued) | Page |
|--|-------|
| MP 139.9 EB - SR 58 Access Drive (Locked Manual Gate) | 4-94 |
| MP 140.0 WB - SR 58 Access Drive | 4-96 |
| MP 141.1 EB - Amherst MB | 4-99 |
| MP 141.3 WB - Amherst MB Access Drive | 4-102 |
| MP 159.4 WB - Admin Building | 4-105 |
| MP 159.5 EB - Admin Building Access Drive | 4-108 |
| MP 170.1 EB - Towpath SP Back Gate | 4-111 |
| MP 170.1 WB - Great Lakes SP Back Gate | 4-114 |
| MP 173.9 EB - Boston MB | 4-117 |
| MP 173.9 WB - Boston MB Access Drive | 4-120 |
| MP 184.8 EB - Stow Road Access Drive | 4-122 |
| MP 184.8 WB - Stow Road Access Drive | 4-125 |
| MP 197.0 EB - Brady's Leap SP Back Gate | 4-128 |
| MP 197.0 WB - Portage SP Back Gate | 4-131 |
| MP 198.5 WB - Hiram MB Access Drive | 4-133 |
| MP 198.6 EB - Hiram MB | 4-135 |
| MP 202.8 EB - Bryant Road Access Drive | 4-138 |
| MP 202.8 WB - Bryant Road Access Drive | 4-141 |
| MP 219.4 EB - Mahoning Avenue Access Drive (Salt Dome) | 4-144 |
| MP 219.4 WB - Mahoning Avenue Access Drive | 4-147 |
| MP 228.1 EB - Canfield MB | 4-150 |
| MP 228.2 WB - Canfield MB Access Drive | 4-153 |
| MP 237.2 EB - Glacier Hills SP Back Gate | 4-156 |
| MP 237.2 WB - Mahoning Valley SP Back Gate | 4-159 |
| MP 239.0 WB - Eastgate Back Gate | 4-162 |
| | |



OTIC Access Gate Diversion Route I-80/I-90 Westbound MP 0.45

| Gate Location | Direction | Description |
|---------------|-----------|---|
| MP 0.45 | WB | US 20 Access Drive (Locked Manual Gate) |



- Access Gate Location
- Primary Diversion Route
- Alternate Diversion Route

Primary Diversion Route

- Exit Ohio Turnpike (I-80/I-90) West at Milepost 0.45
- Turn Left onto US 20 West (10.2 mi.)
- Turn Right onto SR 127 North (5.1 mi.)
- Merge onto I-69 North (1.6 mi.)
- Take Exit 156 to Indiana Toll Road I-80/I-90 West

Alternate Diversion Route

- Exit Ohio Turnpike (I-80) West at Milepost 0.45
- Turn **Right** onto **US 20 East** (0.7 mi.)
- Turn Right onto County Road M.50 South (1.4 mi.)
- Turn Right onto County Road M.75 South (9.5 mi.)
- Turn Left onto US 20 West (4.0 mi.)
- Turn Right onto I-69 North (7.8 mi.)
- Take Exit 156 to Indiana Toll Road I-80/I-90 West

- Diversion route is for passenger vehicle use only.
- Diversion route should be driven to make sure there are no obstructions, weather related issues, local detours, etc.
- Removal of entrapped commercial vehicles will depend on the expected duration of the closure.
- During a prolonged closure or major incident the County EMA may be able to provide water, blankets, gasoline, food, etc. for entrapped motorists.
- The County EMA may be able to provide four wheelers, generators, PCMBs, power tools, etc. to help manage and/or clear the incident area.

| Jurisdiction | Notes |
|-----------------|---|
| | OSHP Turnpike Operations |
| Highway Patrol | Indiana State Police – Toll Road |
| | Indiana State Police – Fort Wayne District 22 |
| ODOT District | District 2 |
| InDOT District | Indiana DOT Fort Wayne District |
| ODOT TMC | Central Office - Columbus |
| Indiana TMC | Option 1 |
| City/Village | Angola, IN PD |
| County Engineer | Williams County Engineer |
| County Engineer | Stueben County IN Engineer (ext 3600) |
| County Sheriff | Williams County Sheriff |
| County Sherin | Stueben County IN Sheriff |
| County EMA | Williams County EMA |
| | Stueben County IN (ext 3400) |
| Township | N/A |
| Indiana | Indiana Toll Road Traffic Management Center |



OTIC Access Gate Diversion Route I-80/I-90 Westbound MP 16.0

General Play Information

| Gate Location | Direction | Description |
|---------------|-----------|--|
| MP 16.0 | WB | Kunkle Maintenance Building Access Drive |



Access Gate LocationPrimary Diversion Route

Alternate Diversion Route

Primary Diversion Route

- Exit Ohio Turnpike (I-80/I-90) West at Milepost 16.0
- Turn Left onto County Road 17 North (2.1 mi.)
- Turn Left onto County Road O West (3.2 mi.)
- Turn Left onto SR 15 South (1.9 mi.)
- Destination Ohio Turnpike Toll Plaza 13 (I-80/I-90) West is on the Right

Alternate Diversion Route

- Exit Ohio Turnpike (I-80/I-90) West at Milepost 16.0
- Turn **Right** onto **County Road 17 South** (1.5 mi.)
- Turn Right onto US 20 ALT West (3.0 mi.)
- Turn **Right** onto **SR 15 North** (1.7 mi.)
- Destination Ohio Turnpike Toll Plaza 13 (I-80/I-90) West is on the Right

Closure Notes

- Diversion route is for passenger vehicle use only.
- Diversion route should be driven to make sure there are no obstructions, weather related issues, local detours, etc.
- Removal of entrapped commercial vehicles will depend on the expected duration of the closure.
- If Toll Plaza is unstaffed then consider staffing during diversion to reduce traffic queue / wait times.
- During a prolonged closure or major incident the County EMA may be able to provide water, blankets, gasoline, food, etc. for entrapped motorists.
- The County EMA may be able to provide four wheelers, generators, PCMBs, power tools, etc. to help manage and/or clear the incident area.

Emergency Closure Notification List

| Jurisdiction | Notes |
|-----------------|---------------------------|
| Highway Patrol | OSHP Turnpike Operations |
| ODOTDistrict | District 2 |
| ODOT TMC | Central Office - Columbus |
| City/Village | N/A |
| County Engineer | Williams County Engineer |
| County Sheriff | Williams County Sheriff |
| County EMA | Williams County EMA |
| Township | N/A |



| Gate Location | Direction | Description |
|---------------|-----------|--|
| MP 16.0 | EB | Kunkle Maintenance Building Access Drive |



- Access Gate Location
 - Primary Diversion Route
 - Alternate Diversion Route

Primary Diversion Route

- Exit Ohio Turnpike (I-80/I-90) East at Milepost 16.0
- Turn Right onto County Road 17 South (1.5 mi.)
- Turn Left onto US 20 ALT East (9.1 mi.)
- Turn Left onto SR 66 North (0.7 mi.)
- Destination Ohio Turnpike Toll Plaza 25 (I-80/I-90) East is on the Right

Alternate Diversion Route

- Exit Ohio Turnpike (I-80/I-90) East at Milepost 16.0
- Turn Left onto County Road 17 North (2.0 mi.)
- Turn **Right** onto **County Road 0 East** (3.0 mi.)
- Continue Straight onto County Road N East (1.2 mi.)
- Continue Straight onto County Road L East (4.7 mi.)
- Turn Right onto SR 66 South (2.4 mi.)
- Destination Ohio Turnpike Toll Plaza 25 (I-80/I-90) East is on the Left

- Diversion route is for passenger vehicle use only.
- Diversion route should be driven to make sure there are no obstructions, weather related issues, local detours, etc.
- Removal of entrapped commercial vehicles will depend on the expected duration of the closure.
- If Toll Plaza is unstaffed then consider staffing during diversion to reduce traffic queue / wait times.
- During a prolonged closure or major incident the County EMA may be able to provide water, blankets, gasoline, food, etc. for entrapped motorists.
- The County EMA may be able to provide four wheelers, generators, PCMBs, power tools, etc. to help manage and/or clear the incident area.

| Jurisdiction | Notes |
|---------------------|--|
| Highway Patrol | OSHP Turnpike Operations |
| ODOTDistrict | District 2 |
| ODOT TMC | Central Office - Columbus |
| City/Village | Village of West Unity PD (only notify if Primary Diversion is in effect) |
| | Williams County Engineer |
| County Engineer | Fulton County Engineer |
| County Shariff | Williams County Sheriff |
| County Sheriff | Fulton County Sheriff |
| County EMA | Williams County EMA |
| | Fulton County EMA |
| Township | N/A |
| Defer to Annondiv D | for contact information |



OTIC Access Gate Diversion Route I-80/I-90 Westbound MP 20.8

| Gate Location | Direction | Description |
|---------------|-----------|---------------------------------------|
| MP 20.8 | WB | Indian Meadow Service Plaza Back Gate |



- Access Gate Location
- Primary Diversion Route
- Alternate Diversion Route

Primary Diversion Route

- Exit Ohio Turnpike (I-80/I-90) West at Milepost 20.8
- Turn Left onto County Road 50 West (0.7 mi.)
- Turn Left onto US 127 South (1.6 mi.)
- Turn Right onto US 20 ALT West (6.4 mi.)
- Turn **Right** onto **SR 15 North** (1.7 mi.)
- Destination Ohio Turnpike Toll Plaza 13 (I-80/I-90) West is on the Right

Alternate Diversion Route

- Exit Ohio Turnpike (I-80/I-90) West at Milepost 20.8
- Turn Left onto County Road 50 West (0.7 mi.)
- Turn Right onto US 127 North (4.1 mi.)
- Turn Left onto US 20 West (7.6 mi.)
- Turn Left onto SR 15 South (3.7 mi.)
- Destination Ohio Turnpike Toll Plaza 13 (I-80/I-90) West is on the Right

- Diversion route is for passenger vehicle use only.
- Diversion route should be driven to make sure there are no obstructions, weather related issues, local detours, etc.
- Removal of entrapped commercial vehicles will depend on the expected duration of the closure.
- If Toll Plaza is unstaffed then consider staffing during diversion to reduce traffic queue / wait times.
- During a prolonged closure or major incident the County EMA may be able to provide water, blankets, gasoline, food, etc. for entrapped motorists.
- The County EMA may be able to provide four wheelers, generators, PCMBs, power tools, etc. to help manage and/or clear the incident area.

| Jurisdiction | Notes |
|-----------------|--|
| Highway Patrol | OSHP Turnpike Operations |
| ODOT District | District 2 |
| ODOT TMC | Central Office - Columbus |
| City/Village | Village of West Unity PD (only notify if Primary Diversion is in effect) |
| County Engineer | Williams County Engineer |
| County Sheriff | Williams County Sheriff |
| County EMA | Williams County EMA |
| Township | N/A |



OTIC Access Gate Diversion Route I-80/I-90/I-76 Eastbound MP 20.8

General Play Information

| Gate Location | Direction | Description |
|---------------|-----------|--------------------------------------|
| MP 20.8 | EB | Tiffin River Service Plaza Back Gate |



Access Gate LocationPrimary Diversion Route

Alternate Diversion Route

Primary Diversion Route

- Exit Ohio Turnpike (I-80/I-90) East at Milepost 20.8
- Turn Right onto County Road M West (0.9 mi.)
- Turn Left onto SR 127 South (1.1 mi.)
- Turn Left onto US 20 ALT East (5.6 mi.)
- Turn **Right** onto **SR 66 North** (0.8 mi.)
- Destination Ohio Turnpike Toll Plaza 25 (I-80/I-90) East is on the Right

Alternate Diversion Route

- Exit Ohio Turnpike (I-80/I-90) East at Milepost 20.8
- Turn Right onto County Road M West (0.9 mi.)
- Turn Right onto SR 127 North (4.6 mi.)
- Turn **Right** onto **US 20 East** (4.3 mi.)
- Turn Right onto SR 66 South (5.9 mi.)
- Destination Ohio Turnpike Toll Plaza 25 (I-80/I-90) East is on the Left

- Diversion route is for passenger vehicle use only.
- Diversion route should be driven to make sure there are no obstructions, weather related issues, local detours, etc.
- Removal of entrapped commercial vehicles will depend on the expected duration of the closure.
- If Toll Plaza is unstaffed then consider staffing during diversion to reduce traffic queue / wait times.
- During a prolonged closure or major incident the County EMA may be able to provide water, blankets, gasoline, food, etc. for entrapped motorists.
- The County EMA may be able to provide four wheelers, generators, PCMBs, power tools, etc. to help manage and/or clear the incident area.

| Jurisdiction | Notes |
|-----------------|--|
| Highway Patrol | OSHP Turnpike Operations |
| ODOT District | District 2 |
| ODOT TMC | Central Office - Columbus |
| City/Villago | Village of West Unity PD (only notify if Primary Diversion is in effect) |
| City/Village | Village of Fayette PD (only notify if Alternate Diversion is in effect) |
| County Engineer | Williams County Engineer |
| County Engineer | Fulton County Engineer |
| County Sheriff | Williams County Sheriff |
| | Fulton County Sheriff |
| County EMA | Williams County EMA |
| | Fulton County EMA |
| Township | N/A |



OTIC Access Gate Diversion Route I-80/I-90 Eastbound MP 48.4

General Play Information

| Gate Location | Direction | Description |
|---------------|-----------|---|
| MP 48.4 | EB | Swanton Maintenance Building Access Drive |



Access Gate Location

Primary Diversion Route

Alternate Diversion Route

Primary Diversion Route

- Exit Ohio Turnpike (I-80/I-90) East at Milepost 48.4
- Turn Right onto South Fulton-Lucas Road South (1.2 mi.)
- Turn Left onto US 20 ALT East (3.9 mi.)
- Destination Ohio Turnpike Toll Plaza 52 (I-80/I-90) East is on the Left

Alternate Diversion Route

- Exit Ohio Turnpike (I-80/I-90) East at Milepost 48.4
- Turn Left onto South Fulton-Lucas Road North (0.3 mi.)
- Turn **Right** onto **Shaffer Road East** (3.0 mi.)
- Turn **Right** onto **SR 295 South** (1.1 mi.)
- Turn Left onto US 20 ALT East (0.9 mi.)
- Destination Ohio Turnpike Toll Plaza 52 (I-80/I-90) East is on the Left

- Diversion route is for passenger vehicle use only.
- Diversion route should be driven to make sure there are no obstructions, weather related issues, local detours, etc.
- Removal of entrapped commercial vehicles will depend on the expected duration of the closure.
- If Toll Plaza is unstaffed then consider staffing during diversion to reduce traffic queue / wait times.
- During a prolonged closure or major incident the County EMA may be able to provide water, blankets, gasoline, food, etc. for entrapped motorists.
- The County EMA may be able to provide four wheelers, generators, PCMBs, power tools, etc. to help manage and/or clear the incident area.

| Jurisdiction | Notes | |
|-----------------|---|--|
| Highway Patrol | OSHP Turnpike Operations | |
| ODOT District | District 2 | |
| ODOT TMC | Central Office - Columbus | |
| City/Village | Village of Swanton PD (only notify if Primary Diversion is in effect) | |
| County Engineer | Lucas County Engineer | |
| County Sheriff | Lucas County Sheriff | |
| County EMA | Lucas County EMA | |
| Township | N/A | |



OTIC Access Gate Diversion Route I-80/I-90 Westbound MP 48.4

| Gate Location | Direction | Description |
|---------------|-----------|---|
| MP 48.4 | WB | Swanton Maintenance Building Access Drive |



- Access Gate Location
- Primary Diversion Route
- Alternate Diversion Route

Primary Diversion Route

- Exit Ohio Turnpike (I-80/I-90) West at Milepost 48.4
- Turn Right onto South Fulton-Lucas Road South (1.3 mi.)
- Turn **Right** onto **US 20 ALT West** (8.2 mi.)
- Turn **Right** onto **SR 109 North** (2.4 mi.)
- Destination Ohio Turnpike Toll Plaza 39 (I-80/I-90) West is on the Left

Alternate Diversion Route

- Exit Ohio Turnpike (I-80/I-90) West at Milepost 48.4
- Turn Left onto South Fulton-Lucas Road North (0.2 mi.)
- Turn Left onto County Road J (8.0 mi.)
- Turn Left onto SR 109 South (0.8 mi.)
- Destination Ohio Turnpike Toll Plaza 39 (I-80/I-90) West is on the Right

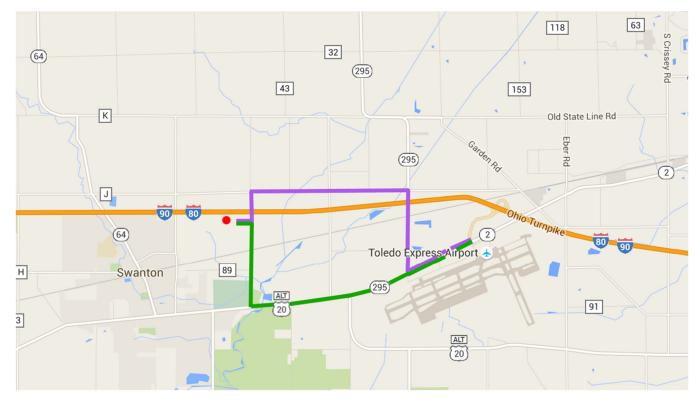
- Diversion route is for passenger vehicle use only.
- Diversion route should be driven to make sure there are no obstructions, weather related issues, local detours, etc.
- Removal of entrapped commercial vehicles will depend on the expected duration of the closure.
- If Toll Plaza is unstaffed then consider staffing during diversion to reduce traffic queue / wait times.
- During a prolonged closure or major incident the County EMA may be able to provide water, blankets, gasoline, food, etc. for entrapped motorists.
- The County EMA may be able to provide four wheelers, generators, PCMBs, power tools, etc. to help manage and/or clear the incident area.

| Jurisdiction | Notes |
|------------------------------|---|
| Highway Patrol | OSHP Turnpike Operations |
| ODOT District District 2 | |
| ODOT TMC | Central Office - Columbus |
| City/Villago | Village of Swanton PD (only notify if Primary Diversion is in effect) |
| City/Village | Village of Delta PD (only notify if Primary Diversion is in effect) |
| County Engineer | Fulton County Engineer |
| County Sheriff | Fulton County Sheriff |
| County EMA Fulton County EMA | |
| Township | N/A |



OTIC Access Gate Diversion Route I-80/I-90 Eastbound MP 49.0

| Gate Location | Direction | Description |
|---------------|-----------|------------------------------------|
| MP 49.0 | EB | Service Plaza 2 (Closed) Back Gate |



- Access Gate Location
 - Primary Diversion Route
- Alternate Diversion Route

Primary Diversion Route

- Exit Ohio Turnpike (I-80/I-90) East at Milepost 49.0
- Turn Right onto Scott Road South (1.1 mi.)
- Turn Left onto US 20 ALT East (3.0 mi.)
- Destination Ohio Turnpike Toll Plaza 52 (I-80/I-90) East is on the Left

Alternate Diversion Route

- Exit Ohio Turnpike (I-80/I-90) East at Milepost 49.0
- Turn Left onto Scott Road North (0.3 mi.)
- Turn **Right** onto **Shaffer Road East** (2.0 mi.)
- Turn Right onto SR 295 South (1.0 mi.)
- Turn Left onto US 20 ALT East (0.9 mi.)
- Destination Ohio Turnpike Toll Plaza 52 (I-80/I-90) East is on the Left

Closure Notes

- Diversion route is for passenger vehicle use only.
- Diversion route should be driven to make sure there are no obstructions, weather related issues, local detours, etc.
- Removal of entrapped commercial vehicles will depend on the expected duration of the closure.
- If Toll Plaza is unstaffed then consider staffing during diversion to reduce traffic queue / wait times.
- During a prolonged closure or major incident the County EMA may be able to provide water, blankets, gasoline, food, etc. for entrapped motorists.
- The County EMA may be able to provide four wheelers, generators, PCMBs, power tools, etc. to help manage and/or clear the incident area.

Emergency Closure Notification List

| Jurisdiction | Notes |
|-----------------|---------------------------|
| Highway Patrol | OSHP Turnpike Operations |
| ODOTDistrict | District 2 |
| ODOT TMC | Central Office - Columbus |
| City/Village | N/A |
| County Engineer | Lucas County Engineer |
| County Sheriff | Lucas County Sheriff |
| County EMA | Lucas County EMA |
| Township | N/A |



| Gate Location | Direction | Description |
|---------------|-----------|------------------------------------|
| MP 49.0 | WB | Service Plaza 2 (Closed) Back Gate |



- Access Gate Location
- Primary Diversion Route
- Alternate Diversion Route

Primary Diversion Route

- Exit Ohio Turnpike (I-80/I-90) West at Milepost 49.0
- Turn Left onto Shaffer Road West (mi.)
- Turn Left onto South Fulton-Lucas Road South (1.5 mi.)
- Turn Right onto US 20 ALT West (8.2 mi.)
- Turn **Right** onto **SR 109 North** (2.4 mi.)
- Destination Ohio Turnpike Toll Plaza 39 (I-80/I-90) West is on the Left

Alternate Diversion Route

- Exit Ohio Turnpike (I-80/I-90) West at Milepost 49.0
- Turn Left onto Shaffer Road West (8.5 mi.)
- Turn Left onto SR 109 South (0.8 mi.)
- Destination Ohio Turnpike Toll Plaza 39 (I-80/I-90) West is on the Right

- Diversion route is for passenger vehicle use only.
- Diversion route should be driven to make sure there are no obstructions, weather related issues, local detours, etc.
- Removal of entrapped commercial vehicles will depend on the expected duration of the closure.
- If Toll Plaza is unstaffed then consider staffing during diversion to reduce traffic queue / wait times.
- During a prolonged closure or major incident the County EMA may be able to provide water, blankets, gasoline, food, etc. for entrapped motorists.
- The County EMA may be able to provide four wheelers, generators, PCMBs, power tools, etc. to help manage and/or clear the incident area.

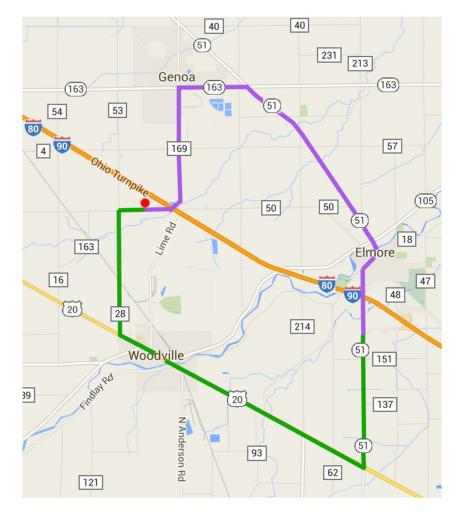
| Jurisdiction | Notes |
|---|---|
| Highway Patrol OSHP Turnpike Operations | |
| ODOT District District 2 | |
| ODOT TMC | Central Office - Columbus |
| City///illege | Village of Swanton PD (only notify if Primary Diversion is in effect) |
| City/Village | Village of Delta PD (only notify if Primary Diversion is in effect) |
| County Engineer | Fulton County Engineer |
| County Sheriff Fulton County Sheriff | |
| County EMA | Fulton County EMA |



OTIC Access Gate Diversion Route I-80/I-90/I-76 Eastbound MP 76.9

General Play Information

| Gate Location | Direction | Description |
|---------------|-----------|---------------------------------|
| MP 76.9 | EB | Wyandot Service Plaza Back Gate |



Access Gate Location

- Primary Diversion Route
- Alternate Diversion Route

Primary Diversion Route

- Exit Ohio Turnpike (I-80/I-90) East at Milepost 76.9
- Turn Right onto Trapp Road West (0.2 mi.)
- Turn Left onto Dutch Road South (2.0 mi.)
- Turn Left onto US 20 East (4.6 mi.)
- Turn Left onto SR 51 North (2.2 mi.)
- Destination Ohio Turnpike Toll Plaza 81 (I-80/I-90) East is on the Right

Alternate Diversion Route

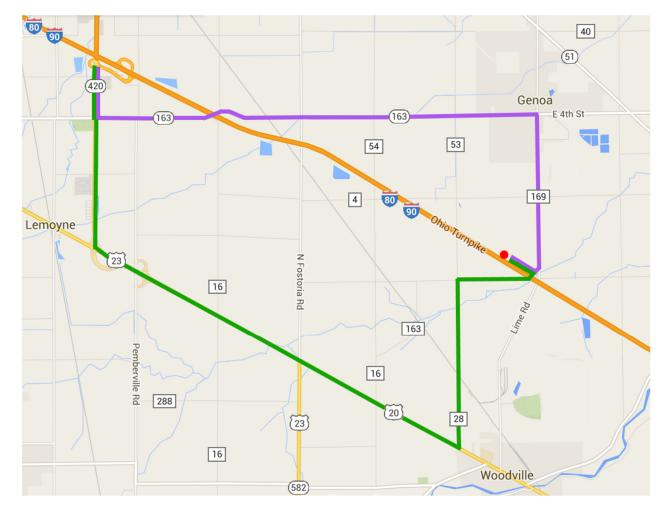
- Exit Ohio Turnpike (I-80/I-90) East at Milepost 76.9
- Turn Left onto Trapp Road East (0.6 mi.)
- Turn Left onto Lime Road North (1.9 mi.)
- Turn Right onto SR 163 East (1.1 mi.)
- Turn Right onto SR 51 South (5.0 mi.)
- Destination Ohio Turnpike Toll Plaza 81 (I-80/I-90) East is on the Left

- Diversion route is for passenger vehicle use only.
- Diversion route should be driven to make sure there are no obstructions, weather related issues, local detours, etc.
- Removal of entrapped commercial vehicles will depend on the expected duration of the closure.
- If Toll Plaza is unstaffed then consider staffing during diversion to reduce traffic queue / wait times
- During a prolonged closure or major incident the County EMA may be able to provide water, blankets, gasoline, food, etc. for entrapped motorists.
- The County EMA may be able to provide four wheelers, generators, PCMBs, power tools, etc. to help manage and/or clear the incident area.

| Jurisdiction | Notes | |
|--------------------------|---|--|
| Highway Patrol | Patrol OSHP Turnpike Operations | |
| ODOT District District 2 | | |
| ODOT TMC | Central Office - Columbus | |
| | Village of Woodville PD (only notify if Primary Diversion is in effect) | |
| City/Village | Village of Genoa PD (only notify if Alternate Diversion is in effect) | |
| | Village of Elmore PD (only notify if Alternate Diversion is in effect) | |
| County Engineer | Sandusky County Engineer | |
| County Engineer | Ottawa County Engineer | |
| County Shoriff | Sandusky County Sheriff | |
| County Sheriff | Ottawa County Sheriff | |
| County EMA | Sandusky County EMA | |
| | Ottawa County EMA | |
| Township N/A | | |



| Gate Location | Direction | Description |
|---------------|-----------|------------------------------------|
| MP 76.9 | WB | Blue Heron Service Plaza Back Gate |



- Access Gate Location
 - Primary Diversion Route
- Alternate Diversion Route

Primary Diversion Route

- Exit Ohio Turnpike (I-80/I-90) West at Milepost 76.9
- Turn Right onto Trapp Road West (0.9 mi.)
- Turn Left onto Dutch Road South (1.1 mi.)
- Turn **Right** onto **US 20 West** (4.9 mi.)
- Take Exit 81A to US 420 North (2.3 mi.)
- Destination Ohio Turnpike Toll Plaza 71 (I-80/I-90) West is on the Right

Alternate Diversion Route

- Exit Ohio Turnpike (I-80/I-90) West at Milepost 76.9
- Turn Left onto Trapp Road East (0.1 mi.)
- Turn Left onto Lime Road North (1.9 mi.)
- Turn Left onto SR 163 West (5.4 mi.)
- Turn **Right** onto **US 420 North** (0.6 mi.)
- Destination Ohio Turnpike Toll Plaza 71 (I-80/I-90) West is on the Right

- Diversion route is for passenger vehicle use only.
- Diversion route should be driven to make sure there are no obstructions, weather related issues, local detours, etc.
- Removal of entrapped commercial vehicles will depend on the expected duration of the closure.
- If Toll Plaza is unstaffed then consider staffing during diversion to reduce traffic queue / wait times
- During a prolonged closure or major incident the County EMA may be able to provide water, blankets, gasoline, food, etc. for entrapped motorists.
- The County EMA may be able to provide four wheelers, generators, PCMBs, power tools, etc. to help manage and/or clear the incident area.

| Jurisdiction | Notes | |
|---|--|--|
| Highway Patrol OSHP Turnpike Operations | | |
| ODOT District District 2 | | |
| ODOT TMC | Central Office - Columbus | |
| City//illogo | Village of Woodville PD (only notify if Primary Diversion is in effect) | |
| City/Village | Village of Genoa PD (only notify if Alternate Diversion is in effect) | |
| | Wood County Engineer | |
| County Engineer | Sandusky County Engineer | |
| | Ottawa County Engineer (only notify if Alternate Diversion is in effect) | |
| | Wood County Sheriff | |
| County Sheriff | Sandusky County Sheriff | |
| | Ottawa County Sheriff (only notify if Alternate Diversion is in effect) | |
| | Wood County EMA | |
| County EMA | Sandusky County EMA | |
| | Ottawa County EMA (only notify if Alternate Diversion is in effect) | |
| Township | N/A | |



General Play Information

| Gate Location | Direction | Description |
|---------------|-----------|--------------------------------------|
| MP 78.8 | EB | S Martin Williston Road Access Drive |



Access Gate Location

- Primary Diversion Route
- Alternate Diversion Route

Primary Diversion Route

- Exit Ohio Turnpike (I-80/I-90) East at Milepost 78.8
- Turn Left onto South Martin Williston Road South (1.0 mi.)
- Turn Right onto SR 105 West (1.5 mi.)
- Turn Left onto US 20 East (3.6 mi.)
- Turn Left onto SR 51 North (2.2 mi.)
- Destination Ohio Turnpike Toll Plaza 81 (I-80/I-90) East is on the Right

Alternate Diversion Route

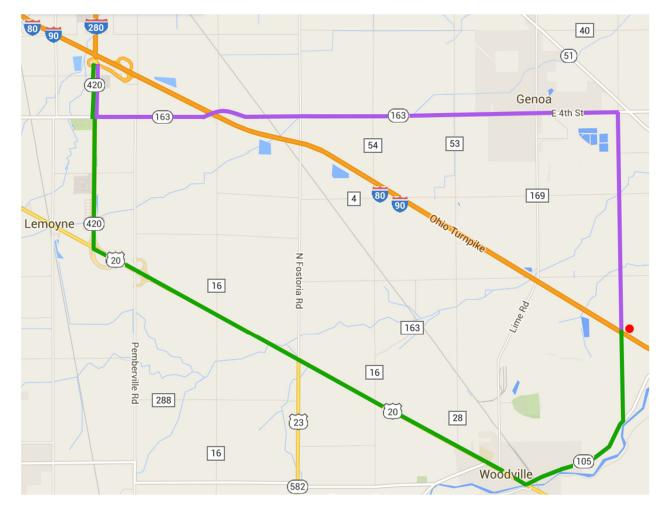
- Exit Ohio Turnpike (I-80/I-90) East at Milepost 78.8
- Turn Right onto South Martin Williston Road North (0.7 mi.)
- Turn Right onto West Witty Road East (1.8 mi.)
- Turn **Right** onto **SR 51 South** (2.3 mi.)
- Destination Ohio Turnpike Toll Plaza 81 (I-80/I-90) East is on the Left

- Diversion route is for passenger vehicle use only.
- Diversion route should be driven to make sure there are no obstructions, weather related issues, local detours, etc.
- Removal of entrapped commercial vehicles will depend on the expected duration of the closure.
- If Toll Plaza is unstaffed then consider staffing during diversion to reduce traffic queue / wait times.
- During a prolonged closure or major incident the County EMA may be able to provide water, blankets, gasoline, food, etc. for entrapped motorists.
- The County EMA may be able to provide four wheelers, generators, PCMBs, power tools, etc. to help manage and/or clear the incident area.

| Jurisdiction | Notes | |
|-----------------|--|--|
| Highway Patrol | OSHP Turnpike Operations | |
| ODOT District | District 2 | |
| ODOT TMC | Central Office - Columbus | |
| City///illogo | Village of Woodville PD (only notify if Primary Diversion is in effect) | |
| City/Village | Village of Elmore PD (only notify if Alternate Diversion is in effect) | |
| County Engineer | Sandusky County Engineer (only notify if Primary Diversion is in effect) | |
| County Engineer | Ottawa County Engineer (only notify if Alternate Diversion is in effect) | |
| County Shoriff | Sandusky County Sheriff (only notify if Primary Diversion is in effect) | |
| County Sheriff | Ottawa County Sheriff (only notify if Alternate Diversion is in effect) | |
| | Sandusky County EMA (only notify if Primary Diversion is in effect) | |
| County EMA | Ottawa County EMA (only notify if Alternate Diversion is in effect) | |
| Township N/A | | |



| Gate Location | Direction | Description |
|---------------|-----------|--------------------------------------|
| MP 78.8 | WB | S Martin Williston Road Access Drive |



- Access Gate Location
 - Primary Diversion Route
- Alternate Diversion Route

Primary Diversion Route

- Exit Ohio Turnpike (I-80/I-90) West at Milepost 78.8
- Turn Left onto South Martin Williston Road South (1.1 mi.)
- Turn Right onto SR 105 West (1.5 mi.)
- Turn **Right** onto **US 20 West** (5.9 mi.)
- Take Exit 81A to US 420 North (2.3 mi.)
- Destination Ohio Turnpike Toll Plaza 71 (I-80/I-90) West is on the Right

Alternate Diversion Route

- Exit Ohio Turnpike (I-80/I-90) West at Milepost 78.8
- Turn Right onto South Martin Williston Road North (2.8 mi.)
- Turn Left onto SR 163 West (6.4 mi.)
- Turn **Right** onto **US 420 North** (0.6 mi.)
- Destination Ohio Turnpike Toll Plaza 71 (I-80/I-90) West is on the Right

- Diversion route is for passenger vehicle use only.
- Diversion route should be driven to make sure there are no obstructions, weather related issues, local detours, etc.
- Removal of entrapped commercial vehicles will depend on the expected duration of the closure.
- If Toll Plaza is unstaffed then consider staffing during diversion to reduce traffic queue / wait times.
- During a prolonged closure or major incident the County EMA may be able to provide water, blankets, gasoline, food, etc. for entrapped motorists.
- The County EMA may be able to provide four wheelers, generators, PCMBs, power tools, etc. to help manage and/or clear the incident area.

| Jurisdiction | Notes | |
|-----------------|--|--|
| Highway Patrol | OSHP Turnpike Operations | |
| ODOTDistrict | District 2 | |
| ODOT TMC | Central Office - Columbus | |
| City/\/illogo | Village of Woodville PD (only notify if Primary Diversion is in effect) | |
| City/Village | Village of Genoa PD (only notify if Alternate Diversion is in effect) | |
| | Wood County Engineer | |
| County Engineer | Sandusky County Engineer | |
| | Ottawa County Engineer (only notify if Alternate Diversion is in effect) | |
| | Wood County Sheriff | |
| County Sheriff | Sandusky County Sheriff | |
| | Ottawa County Sheriff (only notify if Alternate Diversion is in effect) | |
| | Wood County EMA | |
| County EMA | Sandusky County EMA | |
| | Ottawa County EMA (only notify if Alternate Diversion is in effect) | |
| Township | N/A | |



OTIC Access Gate Diversion Route I-80/I-90 Eastbound MP 79.4

General Play Information

| Gate Location | Direction | Description |
|---------------|-----------|--|
| MP 79.4 | EB | Elmore Maintenance Building Access Drive |



Access Gate Location

- Primary Diversion Route
- Alternate Diversion Route

Primary Diversion Route

- Exit Ohio Turnpike (I-80/I-90) East at Milepost 79.4
- Turn Right onto SR 105 West (2.4 mi.)
- Turn Left onto US 20 East (3.6 mi.)
- Turn Left onto SR 51 North (2.2 mi.)
- Destination Ohio Turnpike Toll Plaza 81 (I-80/I-90) East is on the Right

Alternate Diversion Route

- Exit Ohio Turnpike (I-80/I-90) East at Milepost 79.4
- Turn Left onto SR 105 East (1.7 mi.)
- Turn Right onto SR 51 South (1.7 mi.)
- Destination Ohio Turnpike Toll Plaza 81 (I-80/I-90) East is on the Left

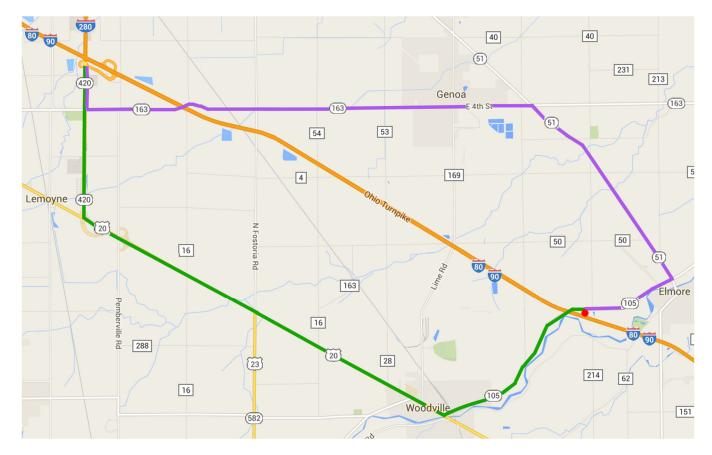
- Diversion route is for passenger vehicle use only.
- Diversion route should be driven to make sure there are no obstructions, weather related issues, local detours, etc.
- Removal of entrapped commercial vehicles will depend on the expected duration of the closure.
- If Toll Plaza is unstaffed then consider staffing during diversion to reduce traffic queue / wait times.
- During a prolonged closure or major incident the County EMA may be able to provide water, blankets, gasoline, food, etc. for entrapped motorists.
- The County EMA may be able to provide four wheelers, generators, PCMBs, power tools, etc. to help manage and/or clear the incident area.

| Jurisdiction | Notes | |
|------------------------------------|--|--|
| Highway Patrol | OSHP Turnpike Operations | |
| ODOT District | District 2 | |
| ODOT TMC Central Office - Columbus | | |
| City/Village | Village of Woodville PD (only notify if Primary Diversion is in effect) | |
| | Village of Elmore PD (only notify if Alternate Diversion is in effect) | |
| County Engineer | Sandusky County Engineer (only notify if Primary Diversion is in effect) | |
| County Engineer | Ottawa County Engineer | |
| County Shoriff | Sandusky County Sheriff (only notify if Primary Diversion is in effect) | |
| County Sheriff | Ottawa County Sheriff | |
| | Sandusky County EMA (only notify if Primary Diversion is in effect) | |
| County EMA | Ottawa County EMA | |
| Township | N/A | |



OTIC Access Gate Diversion Route I-80/I-90 Westbound MP 79.7

| Gate Location | Direction | Description |
|---------------|-----------|--|
| MP 79.7 | WB | Elmore Maintenance Building Access Drive |



- Access Gate Location
 - Primary Diversion Route
- Alternate Diversion Route

Primary Diversion Route

- Exit Ohio Turnpike (I-80/I-90) West at Milepost 79.7
- Turn Left onto SR 105 West (1.7 mi.)
- Turn **Right** onto **US 20 West** (5.9 mi.)
- Take Exit 81A to US 420 North (2.3 mi.)
- Destination Ohio Turnpike Toll Plaza 71 (I-80/I-90) West is on the Right

Alternate Diversion Route

- Exit Ohio Turnpike (I-80/I-90) West at Milepost 79.7
- Turn **Right** onto **SR 105 East** (1.5 mi.)
- Turn Left onto SR 51 North (3.3 mi.)
- Turn Left onto SR 163 West (6.6 mi.)
- Turn Right onto US 420 North (0.6 mi.)
- Destination Ohio Turnpike Toll Plaza 71 (I-80/I-90) West is on the Right

- Diversion route is for passenger vehicle use only.
- Diversion route should be driven to make sure there are no obstructions, weather related issues, local detours, etc.
- Removal of entrapped commercial vehicles will depend on the expected duration of the closure.
- If Toll Plaza is unstaffed then consider staffing during diversion to reduce traffic queue / wait times.
- During a prolonged closure or major incident the County EMA may be able to provide water, blankets, gasoline, food, etc. for entrapped motorists.
- The County EMA may be able to provide four wheelers, generators, PCMBs, power tools, etc. to help manage and/or clear the incident area.

| Jurisdiction | Notes |
|-----------------|--|
| Highway Patrol | OSHP Turnpike Operations |
| ODOT District | District 2 |
| ODOT TMC | Central Office - Columbus |
| | Village of Woodville PD (only notify if Primary Diversion is in effect) |
| City/Village | Village of Genoa PD (only notify if Alternate Diversion is in effect) |
| | Village of Elmore PD (only notify if Alternate Diversion is in effect) |
| | Wood County Engineer |
| County Engineer | Sandusky County Engineer (only notify if Primary Diversion is in effect) |
| | Ottawa County Engineer (only notify if Alternate Diversion is in effect) |
| | Wood County Sheriff |
| County Sheriff | Sandusky County Sheriff (only notify if Primary Diversion is in effect) |
| | Ottawa County Sheriff (only notify if Alternate Diversion is in effect) |
| | Wood County EMA |
| County EMA | Sandusky County EMA (only notify if Primary Diversion is in effect) |
| | Ottawa County EMA (only notify if Alternate Diversion is in effect) |
| Township | |



OTIC Access Gate Diversion Route I-80/I-90 Eastbound MP 93.1

| Gate Location | Direction | Description |
|---------------|-----------|---------------------------------------|
| MP 93.1 | EB | Shannon Road Access Drive (Salt Dome) |



- Access Gate Location
 - Primary Diversion Route
 - Alternate Diversion Route

Primary Diversion Route

- Exit Ohio Turnpike (I-80/I-90) East at Milepost 93.1
- Turn Left onto Shannon Road South (0.7 mi.)
- Turn **Right** onto **Werth Road South** (0.5 mi.)
- Turn Left onto Kelly Road East (0.5 mi.)
- Turn Right onto North Township Line Road South (0.6 mi.)
- Turn Right onto US 6 West (1.3 mi.)
- Take Ramp to US 20 East / SR 19 South (17.3 mi.)
- Turn Left onto SR 4 North (5.6 mi.)
- Destination Ohio Turnpike Toll Plaza 110 (I-80/I-90) East is on the Left

Alternate Diversion Route

- Exit Ohio Turnpike (I-80/I-90) East at Milepost 93.1
- Turn Left onto Shannon Road South (0.7 mi.)
- Turn **Right** onto **Werth Road South** (0.5 mi.)
- Turn Left onto Kelly Road East (0.5 mi.)
- Turn Right onto North Township Line Road South (0.6 mi.)
- Turn Left onto US 6 East (14.3 mi.)
- Take Ramp to SR 2 East (3.8 mi.)
- Take Ramp to SR 4 South (4.3 mi.)
- Destination Ohio Turnpike Toll Plaza 110 (I-80/I-90) East is on the Right

- Diversion route is for passenger vehicle use only.
- Diversion route should be driven to make sure there are no obstructions, weather related issues, local detours, etc.
- Removal of entrapped commercial vehicles will depend on the expected duration of the closure.
- If Toll Plaza is unstaffed then consider staffing during diversion to reduce traffic queue / wait times.
- During a prolonged closure or major incident the County EMA may be able to provide water, blankets, gasoline, food, etc. for entrapped motorists.
- The County EMA may be able to provide four wheelers, generators, PCMBs, power tools, etc. to help manage and/or clear the incident area.

| Notes | |
|---|--|
| OSHP Turnpike Operations | |
| District 2 | |
| District 3 | |
| Central Office - Columbus | |
| Clyde PD (only notify if Primary Diversion is in effect) | |
| Bellevue PD (only notify if Primary Diversion is in effect) | |
| Fremont PD (only notify if Primary Diversion is in effect) | |
| Sandusky County Engineer | |
| Erie County Engineer | |
| Huron County Engineer (only notify if Primary Diversion is in effect) | |
| Sandusky County Sheriff | |
| Erie County Sheriff | |
| Huron County Sheriff (only notify if Primary Diversion is in effect) | |
| Sandusky County EMA | |
| Erie County EMA | |
| Huron County EMA (only notify if Primary Diversion is in effect) | |
| Perkins Township PD (only notify if Alternate Diversion is in effect) | |
| | |



General Play Information

| Gate Location | Direction | Description |
|---------------|-----------|---------------------------|
| MP 93.1 | WB | Shannon Road Access Drive |



Access Gate Location

- Primary Diversion Route
- Alternate Diversion Route

Primary Diversion Route

- Exit Ohio Turnpike (I-80/I-90) West at Milepost 93.1
- Turn Left onto Shannon Road South (0.7 mi.)
- Turn **Right** onto **Werth Road South** (0.5 mi.)
- Turn Left onto Kelly Road East (0.5 mi.)
- Turn Right onto North Township Line Road South (0.6 mi.)
- Turn **Right** onto **US 6 West** (1.1 mi.)
- Take Ramp to US 20 West / SR 19 North (1.7 mi.)
- Take Exit 101 to SR 53 North (0.2 mi)
- Turn Left onto SR 53 North (2.1 mi.)
- Destination Ohio Turnpike Toll Plaza 91 (I-80/I-90) West is on the Right

Closure Notes

- Diversion route is for passenger vehicle use only.
- Diversion route should be driven to make sure there are no obstructions, weather related issues, local detours, etc.
- Removal of entrapped commercial vehicles will depend on the expected duration of the closure.
- If Toll Plaza is unstaffed then consider staffing during diversion to reduce traffic queue / wait times.
- During a prolonged closure or major incident the County EMA may be able to provide water, blankets, gasoline, food, etc. for entrapped motorists.
- The County EMA may be able to provide four wheelers, generators, PCMBs, power tools, etc. to help manage and/or clear the incident area.

Emergency Closure Notification List

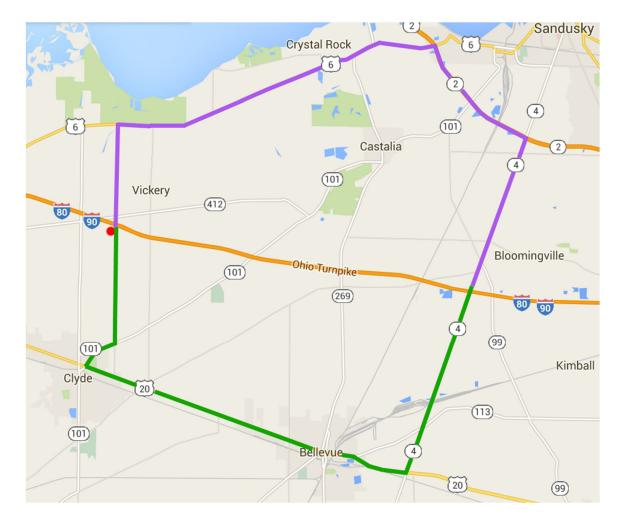
| Jurisdiction | Notes | |
|-----------------|--|--|
| Highway Patrol | OSHP Turnpike Operations | |
| ODOT District | District 2 | |
| ODOT TMC | Central Office - Columbus | |
| City/Village | Fremont PD (only notify if Primary Diversion is in effect) | |
| County Engineer | Sandusky County Engineer | |
| County Sheriff | Sandusky County Sheriff | |
| County EMA | Sandusky County EMA | |
| Township | N/A | |



OTIC Access Gate Diversion Route I-80/I-90 Eastbound MP 100.0

General Play Information

| Gate Location | Direction | Description |
|---------------|-----------|---|
| MP 100.0 | EB | Commodore Perry Service Plaza Back Gate |



Access Gate Location

Primary Diversion Route

Alternate Diversion Route

Primary Diversion Route

- Exit Ohio Turnpike (I-80/I-90) East at Milepost 100.0
- Turn Right onto Yorktown Road South (3.3 mi.)
- Turn **Right** onto SR 101 **West** (1.1 mi.)
- Turn Left onto US 20 East (9.7 mi.)
- Turn Left onto SR 4 North (5.6 mi.)
- Destination Ohio Turnpike Toll Plaza 110 (I-80/I-90) East is on the Left

Alternate Diversion Route

- Exit Ohio Turnpike (I-80/I-90) East at Milepost 100.0
- Turn Left onto Yorktown Road North (3.1 mi.)
- Turn Right onto US 6 East (9.4 mi.)
- Take **Ramp** to **SR 2 East** (3.8 mi.)
- Take **Ramp** to **SR 4 South** (4.3 mi.)
- Destination Ohio Turnpike Toll Plaza 110 (I-80/I-90) East is on the Right

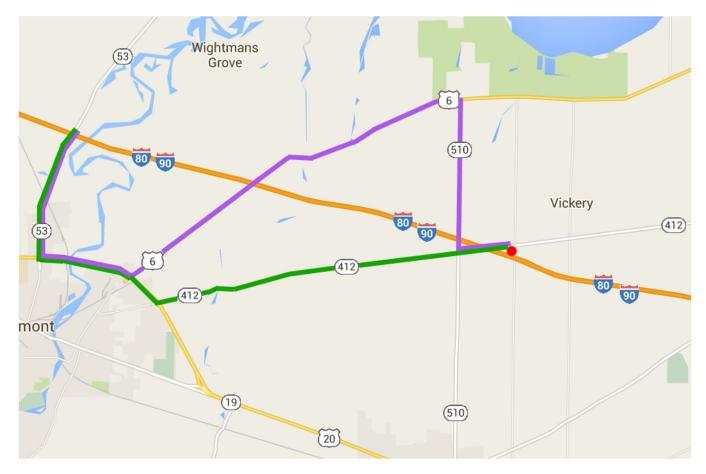
- Diversion route is for passenger vehicle use only.
- Diversion route should be driven to make sure there are no obstructions, weather related issues, local detours, etc.
- Removal of entrapped commercial vehicles will depend on the expected duration of the closure.
- If Toll Plaza is unstaffed then consider staffing during diversion to reduce traffic queue / wait times.
- During a prolonged closure or major incident the County EMA may be able to provide water, blankets, gasoline, food, etc. for entrapped motorists.
- The County EMA may be able to provide four wheelers, generators, PCMBs, power tools, etc. to help manage and/or clear the incident area.

| Jurisdiction | Notes | |
|-----------------|---|--|
| Highway Patrol | OSHP Turnpike Operations | |
| | District 2 | |
| ODOTDistrict | District 3 | |
| ODOT TMC | Central Office - Columbus | |
| City/Villago | Clyde PD (only notify if Primary Diversion is in effect) | |
| City/Village | Bellevue PD (only notify if Primary Diversion is in effect) | |
| | Sandusky County Engineer | |
| County Engineer | Erie County Engineer | |
| | Huron County Engineer (only notify if Primary Diversion is in effect) | |
| | Sandusky County Sheriff | |
| County Sheriff | Erie County Sheriff | |
| | Huron County Sheriff (only notify if Primary Diversion is in effect) | |
| | Sandusky County EMA | |
| County EMA | Erie County EMA | |
| | Huron County EMA (only notify if Primary Diversion is in effect) | |
| Township | Perkins Township PD (only notify if Alternate Diversion is in effect) | |



OTIC Access Gate Diversion Route I-80/I-90 Westbound MP 100.0

| Gate Location | Direction | Description |
|---------------|-----------|--------------------------------------|
| MP 100.0 | WB | Erie Islands Service Plaza Back Gate |



- Access Gate Location
- Primary Diversion Route
- Alternate Diversion Route

Primary Diversion Route

- Exit Ohio Turnpike (I-80/I-90) West at Milepost 100.0
- Turn Left onto Yorktown Road North (0.1 mi.)
- Turn Left onto SR 412 West (6.3 mi.)
- Take Ramp to US 6 West / US 20 West / SR 19 North (2.4 mi.)
- Take Exit 101 to SR 53 North (0.2 mi)
- Turn Left onto SR 53 North (2.1 mi.)
- Destination Ohio Turnpike Toll Plaza 91 (I-80/I-90) West is on the Right

Alternate Diversion Route

- Exit Ohio Turnpike (I-80/I-90) West at Milepost 100.0
- Turn Left onto Yorktown Road North (0.1 mi.)
- Turn Left onto SR 412 West (1.0 mi.)
- Turn Right onto SR 510 North (2.7 mi.)
- Turn Left onto US 6 West (8.0 mi.)
- Take Ramp to US 6 West / US 20 West / SR 19 North (1.7 mi.)
- Take Exit 101 to SR 53 North (0.2 mi)
- Turn Left onto SR 53 North (2.1 mi.)
- Destination Ohio Turnpike Toll Plaza 91 (I-80/I-90) West is on the Right

- Diversion route is for passenger vehicle use only.
- Diversion route should be driven to make sure there are no obstructions, weather related issues, local detours, etc.
- Removal of entrapped commercial vehicles will depend on the expected duration of the closure.
- If Toll Plaza is unstaffed then consider staffing during diversion to reduce traffic queue / wait times.
- During a prolonged closure or major incident the County EMA may be able to provide water, blankets, gasoline, food, etc. for entrapped motorists.
- The County EMA may be able to provide four wheelers, generators, PCMBs, power tools, etc. to help manage and/or clear the incident area.

| Jurisdiction | Notes |
|-----------------|--|
| Highway Patrol | OSHP Turnpike Operations |
| ODOT District | District 2 |
| ODOT TMC | Central Office - Columbus |
| City/Village | Fremont PD (only notify if Primary Diversion is in effect) |
| County Engineer | Sandusky County Engineer |
| County Sheriff | Sandusky County Sheriff |
| County EMA | Sandusky County EMA |
| Township | N/A |



OTIC Access Gate Diversion Route I-80/I-90 Eastbound MP 100.7

General Play Information

| Gate Location | Direction | Description |
|---------------|-----------|---|
| MP 100.7 | EB | Fuller Road Access Drive (Locked Manual Gate) |



Access Gate Location

- Primary Diversion Route
- Alternate Diversion Route

Primary Diversion Route

- Exit Ohio Turnpike (I-80/I-90) East at Milepost 100.7
- Turn Left onto Fuller Road West (0.4 mi.)
- Turn Right onto SR 101 West (1.1 mi.)
- Turn Left onto US 20 East (9.7 mi.)
- Turn Left onto SR 4 North (5.6 mi.)
- Destination Ohio Turnpike Toll Plaza 110 (I-80/I-90) East is on the Left

Alternate Diversion Route

- Exit Ohio Turnpike (I-80/I-90) East at Milepost 100.7
- Turn Left onto Fuller Road West (0.4 mi.)
- Turn Right onto US 6 East (9.4 mi.)
- Take **Ramp** to **SR 2 East** (3.8 mi.)
- Take **Ramp** to **SR 4 South** (4.3 mi.)
- Destination Ohio Turnpike Toll Plaza 110 (I-80/I-90) East is on the Right

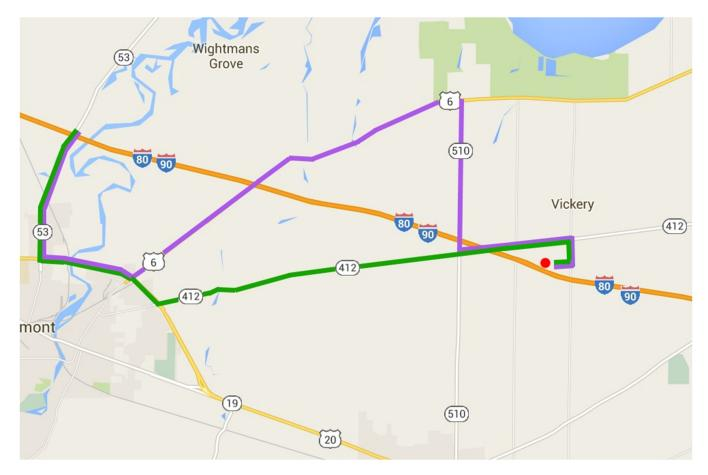
- Diversion route is for passenger vehicle use only.
- Diversion route should be driven to make sure there are no obstructions, weather related issues, local detours, etc.
- Removal of entrapped commercial vehicles will depend on the expected duration of the closure.
- If Toll Plaza is unstaffed then consider staffing during diversion to reduce traffic queue / wait times.
- During a prolonged closure or major incident the County EMA may be able to provide water, blankets, gasoline, food, etc. for entrapped motorists.
- The County EMA may be able to provide four wheelers, generators, PCMBs, power tools, etc. to help manage and/or clear the incident area.

| Jurisdiction | Notes | |
|-----------------|---|--|
| Highway Patrol | OSHP Turnpike Operations | |
| | District 2 | |
| ODOTDistrict | District 3 | |
| ODOT TMC | Central Office - Columbus | |
| City/Villago | Clyde PD (only notify if Primary Diversion is in effect) | |
| City/Village | Bellevue PD (only notify if Primary Diversion is in effect) | |
| | Sandusky County Engineer | |
| County Engineer | Erie County Engineer | |
| | Huron County Engineer (only notify if Primary Diversion is in effect) | |
| | Sandusky County Sheriff | |
| County Sheriff | Erie County Sheriff | |
| | Huron County Sheriff (only notify if Primary Diversion is in effect) | |
| | Sandusky County EMA | |
| County EMA | Erie County EMA | |
| | Huron County EMA (only notify if Primary Diversion is in effect) | |
| Township | Perkins Township PD (only notify if Alternate Diversion is in effect) | |



OTIC Access Gate Diversion Route I-80/I-90 Westbound MP 100.7

| Gate Location | Direction | Description |
|---------------|-----------|--|
| MP 100.7 | WB | Fuller Drive Access Drive (Locked Manual Gate) |



- Access Gate Location
- Primary Diversion Route
- Alternate Diversion Route

Primary Diversion Route

- Exit Ohio Turnpike (I-80/I-90) West at Milepost 100.7
- Continue Straight on Fuller Drive East (0.5 mi.)
- Turn Left onto Vickery Road North (0.5 mi.)
- Turn Left onto SR 412 West (7.3 mi.)
- Take Ramp to US 6 West / US 20 West / SR 19 North (2.4 mi.)
- Take Exit 101 to SR 53 North (0.2 mi)
- Turn Left onto SR 53 North (2.1 mi.)
- Destination Ohio Turnpike Toll Plaza 91 (I-80/I-90) West is on the Right

Alternate Diversion Route

- Exit Ohio Turnpike (I-80/I-90) West at Milepost 100.7
- Continue Straight on Fuller Drive East (0.5 mi.)
- Turn Left onto Vickery North (0.5 mi.)
- Turn Left onto SR 412 West (2.0 mi.)
- Turn Right onto SR 510 North (2.7 mi.)
- Turn Left onto US 6 West (8.0 mi.)
- Take Ramp to US 6 West / US 20 West / SR 19 North (1.7 mi.)
- Take Exit 101 to SR 53 North (0.2 mi)
- Turn Left onto SR 53 North (2.1 mi.)
- Destination Ohio Turnpike Toll Plaza 91 (I-80/I-90) West is on the Right

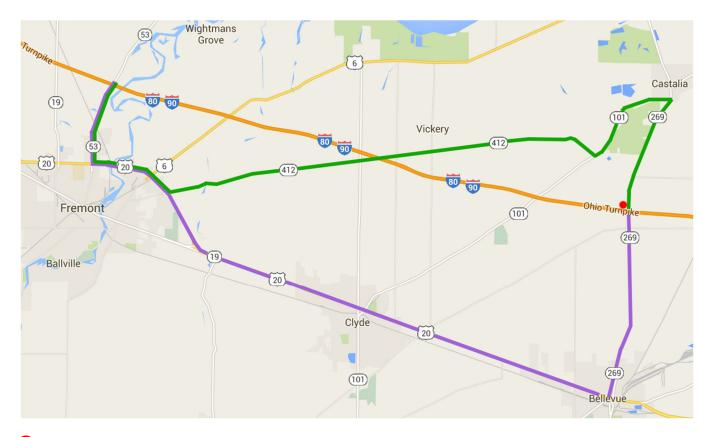
- Diversion route is for passenger vehicle use only.
- Diversion route should be driven to make sure there are no obstructions, weather related issues, local detours, etc.
- Removal of entrapped commercial vehicles will depend on the expected duration of the closure.
- If Toll Plaza is unstaffed then consider staffing during diversion to reduce traffic queue / wait times.
- During a prolonged closure or major incident the County EMA may be able to provide water, blankets, gasoline, food, etc. for entrapped motorists.
- The County EMA may be able to provide four wheelers, generators, PCMBs, power tools, etc. to help manage and/or clear the incident area.

| Jurisdiction | Notes |
|-----------------|--|
| Highway Patrol | OSHP Turnpike Operations |
| ODOT District | District 2 |
| ODOT TMC | Central Office - Columbus |
| City/Village | Fremont PD (only notify if Primary Diversion is in effect) |
| County Engineer | Sandusky County Engineer |
| County Sheriff | Sandusky County Sheriff |
| County EMA | Sandusky County EMA |
| Township | n/a |



OTIC Access Gate Diversion Route I-80/I-90 Westbound MP 106.8

| Gate Location | Direction | Description |
|---------------|-----------|--|
| MP 106.8 | WB | Castalia Maintenance Building Access Drive |



- Access Gate Location
- Primary Diversion Route
- Alternate Diversion Route

Primary Diversion Route

- Exit Ohio Turnpike (I-80/I-90) West at Milepost 106.8
- Turn Left onto SR 269 North (3.3 mi.)
- Turn Left onto SR 101 West (2.9 mi.)
- Turn **Right** onto **SR 412 West** (12.0 mi.)
- Take Ramp to US 6 West / US 20 West / SR 19 North (2.4 mi.)
- Take Exit 101 to SR 53 North (0.2 mi)
- Turn Left onto SR 53 North (2.1 mi.)
- Destination Ohio Turnpike Toll Plaza 91 (I-80/I-90) West is on the Right

Alternate Diversion Route

- Exit Ohio Turnpike (I-80/I-90) West at Milepost 106.8
- Turn Right onto SR 269 South (5.3 mi.)
- Turn **Right** onto **US 20 West** (16.1 mi.)
- Take Exit 101 to SR 53 North (0.2 mi)
- Turn Left onto SR 53 North (2.1 mi.)
- Destination Ohio Turnpike Toll Plaza 91 (I-80/I-90) West is on the Right

- Diversion route is for passenger vehicle use only.
- Diversion route should be driven to make sure there are no obstructions, weather related issues, local detours, etc.
- Removal of entrapped commercial vehicles will depend on the expected duration of the closure.
- If Toll Plaza is unstaffed then consider staffing during diversion to reduce traffic queue / wait times.
- During a prolonged closure or major incident the County EMA may be able to provide water, blankets, gasoline, food, etc. for entrapped motorists.
- The County EMA may be able to provide four wheelers, generators, PCMBs, power tools, etc. to help manage and/or clear the incident area.

| Jurisdiction | Notes | | |
|-----------------|---|--|--|
| Highway Patrol | OSHP Turnpike Operations | | |
| | District 2 | | |
| ODOTDistrict | District 3 | | |
| ODOT TMC | Central Office - Columbus | | |
| | Clyde PD (only notify if Alternate Diversion is in effect) | | |
| City//illogo | Bellevue PD (only notify if Alternate Diversion is in effect) | | |
| City/Village | Fremont PD | | |
| | Village of Castalia (only notify if Primary Diversion is in effect) | | |
| | Sandusky County Engineer | | |
| County Engineer | Erie County Engineer | | |
| | Huron County Engineer (only notify if Alternate Diversion is in effect) | | |
| | Sandusky County Sheriff | | |
| County Sheriff | Erie County Sheriff | | |
| | Huron County Sheriff (only notify if Alternate Diversion is in effect) | | |
| | Sandusky County EMA | | |
| County EMA | Erie County EMA | | |
| · | Huron County EMA (only notify if Alternate Diversion is in effect) | | |
| Township | N/A | | |



| Gate Location | Direction | Description |
|---------------|-----------|--|
| MP 106.9 | EB | Castalia Maintenance Building Access Drive |



- Access Gate Location
- Primary Diversion Route
- Alternate Diversion Route

Primary Diversion Route

- Exit Ohio Turnpike (I-80/I-90) East at Milepost 106.9
- Turn Left onto SR 269 South (0.4 mi.)
- Turn Right onto Portland Road East (3.9 mi.)
- Turn **Right** onto **SR 4 South** (0.4 mi.)
- Destination Ohio Turnpike Toll Plaza 110 (I-80/I-90) East is on the Right

Alternate Diversion Route

- Exit Ohio Turnpike (I-80/I-90) East at Milepost 106.9
- Turn **Right** onto **SR 269 North** (1.2 mi.)
- Turn Right onto Mason Road East (4.0 mi.)
- Turn **Right** onto **SR 4 South** (1.3 mi.)
- Destination Ohio Turnpike Toll Plaza 110 (I-80/I-90) East is on the Right

Closure Notes

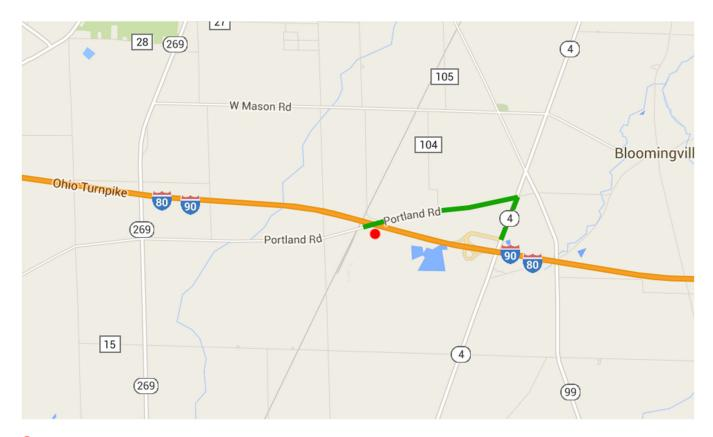
- Diversion route is for passenger vehicle use only.
- Diversion route should be driven to make sure there are no obstructions, weather related issues, local detours, etc.
- Removal of entrapped commercial vehicles will depend on the expected duration of the closure.
- If Toll Plaza is unstaffed then consider staffing during diversion to reduce traffic queue / wait times.
- During a prolonged closure or major incident the County EMA may be able to provide water, blankets, gasoline, food, etc. for entrapped motorists.
- The County EMA may be able to provide four wheelers, generators, PCMBs, power tools, etc. to help manage and/or clear the incident area.

Emergency Closure Notification List

| Jurisdiction | Notes |
|-----------------|---------------------------|
| Highway Patrol | OSHP Turnpike Operations |
| ODOTDistrict | District 3 |
| ODOT TMC | Central Office - Columbus |
| City/Village | N/A |
| County Engineer | Erie County Engineer |
| County Sheriff | Erie County Sheriff |
| County EMA | Erie County EMA |
| Township | N/A |



| Gate Location | Direction | Description |
|---------------|-----------|----------------------------|
| MP 109.4 | EB | Portland Road Access Drive |



- Access Gate Location
- Primary Diversion Route
- Alternate Diversion Route

Primary Diversion Route

- Exit Ohio Turnpike (I-80/I-90) East at Milepost 109.4
- Turn Right onto Portland Road East (1.6 mi.)
- Turn **Right** onto **SR 4 South** (0.4 mi.)
- Destination Ohio Turnpike Toll Plaza 110 (I-80/I-90) East is on the Right

Closure Notes

- Diversion route is for passenger vehicle use only.
- Diversion route should be driven to make sure there are no obstructions, weather related issues, local detours, etc.
- Removal of entrapped commercial vehicles will depend on the expected duration of the closure.
- If Toll Plaza is unstaffed then consider staffing during diversion to reduce traffic queue / wait times.
- During a prolonged closure or major incident the County EMA may be able to provide water, blankets, gasoline, food, etc. for entrapped motorists.
- The County EMA may be able to provide four wheelers, generators, PCMBs, power tools, etc. to help manage and/or clear the incident area.

Emergency Closure Notification List

| Jurisdiction | Notes | |
|-----------------|---------------------------|--|
| Highway Patrol | OSHP Turnpike Operations | |
| ODOTDistrict | District 3 | |
| ODOT TMC | Central Office - Columbus | |
| City/Village | N/A | |
| County Engineer | Erie County Engineer | |
| County Sheriff | Erie County Sheriff | |
| County EMA | Erie County EMA | |
| Township | N/A | |



| Gate Location | Direction | Description |
|---------------|-----------|----------------------------|
| MP 109.4 | WB | Portland Road Access Drive |



- Access Gate Location
 - Primary Diversion Route
 - Alternate Diversion Route

Primary Diversion Route

- Exit Ohio Turnpike (I-80/I-90) West at Milepost 109.4
- Turn Left onto Portland Road West (2.7 mi.)
- Turn Right onto SR 269 North (3.7 mi.)
- Turn Left onto SR 101 West (2.9 mi.)
- Turn **Right** onto **SR 412 West** (12.0 mi.)
- Take Ramp to US 6 West / US 20 West / SR 19 North (2.4 mi.)
- Take Exit 101 to SR 53 North (0.2 mi)
- Turn Left onto SR 53 North (2.1 mi.)
- Destination Ohio Turnpike Toll Plaza 91 (I-80/I-90) West is on the Right

Alternate Diversion Route

- Exit Ohio Turnpike (I-80/I-90) West at Milepost 109.4
- Turn Left onto Portland Road West (2.7 mi.)
- Turn Left onto SR 269 South (4.9 mi.)
- Turn Right onto US 20 West (16.1 mi.)
- Take Exit 101 to SR 53 North (0.2 mi)
- Turn Left onto SR 53 North (2.1 mi.)
- Destination Ohio Turnpike Toll Plaza 91 (I-80/I-90) West is on the Right

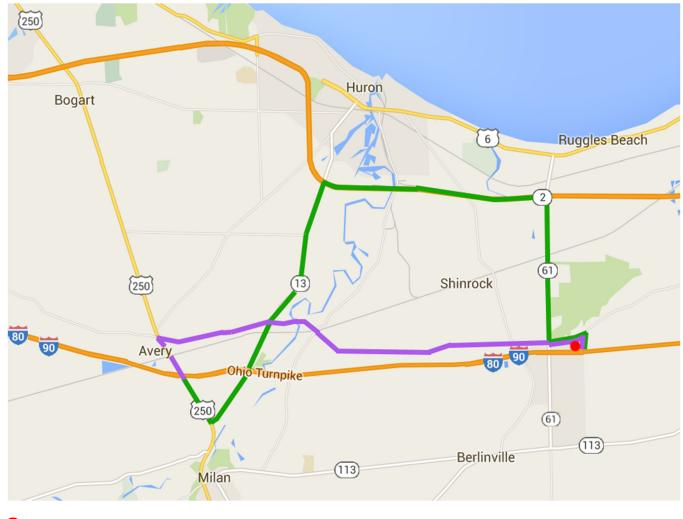
- Diversion route is for passenger vehicle use only.
- Diversion route should be driven to make sure there are no obstructions, weather related issues, local detours, etc.
- Removal of entrapped commercial vehicles will depend on the expected duration of the closure.
- If Toll Plaza is unstaffed then consider staffing during diversion to reduce traffic queue / wait times.
- During a prolonged closure or major incident the County EMA may be able to provide water, blankets, gasoline, food, etc. for entrapped motorists.
- The County EMA may be able to provide four wheelers, generators, PCMBs, power tools, etc. to help manage and/or clear the incident area.

| Jurisdiction | Notes | | |
|-----------------|---|--|--|
| Highway Patrol | OSHP Turnpike Operations | | |
| | District 2 | | |
| ODOTDistrict | District 3 | | |
| ODOT TMC | Central Office - Columbus | | |
| | Clyde PD (only notify if Alternate Diversion is in effect) | | |
| City/Village | Bellevue PD (only notify if Alternate Diversion is in effect) | | |
| City/village | Fremont PD | | |
| | Village of Castalia PD (only notify if Primary Diversion is in effect) | | |
| | Sandusky County Engineer | | |
| County Engineer | Erie County Engineer | | |
| | Huron County Engineer (only notify if Alternate Diversion is in effect) | | |
| | Sandusky County Sheriff | | |
| County Sheriff | Erie County Sheriff | | |
| | Huron County Sheriff (only notify if Alternate Diversion is in effect) | | |
| | Sandusky County EMA | | |
| County EMA | Erie County EMA | | |
| | Huron County EMA (only notify if Alternate Diversion is in effect) | | |
| Township | N/A | | |



General Play Information

| Gate Location | Direction | Description |
|---------------|-----------|------------------------|
| MP 125.2 | WB | Humm Road Access Drive |



Access Gate Location
 Primary Diversion Route

Alternate Diversion Route

Primary Diversion Route

- Exit Ohio Turnpike (I-80/I-90) West at Milepost 125.2
- Turn Left onto Humm Road North (0.6 mi.)
- Turn Left onto Mason Road West (1.2 mi.)
- Turn **Right** onto **SR 61 North** (2.7 mi.)
- Turn Left onto SR 2 West (3.8 mi.)
- Take Exit to SR 13 South (4.8 mi.)
- Take Right onto US 250 West (1.0 mi.)
- Destination Ohio Turnpike Toll Plaza 118 (I-80/I-90) West is on the Right

Alternate Diversion Route

- Exit Ohio Turnpike (I-80/I-90) West at Milepost 125.2
- Turn Left onto Humm Road North (0.6 mi.)
- Turn Left onto Mason Road West (8.2 mi.)
- Turn Left onto US 250 East (0.5 mi.)
- Destination Ohio Turnpike Toll Plaza 118 (I-80/I-90) West is on the Right

- Diversion route is for passenger vehicle use only.
- Diversion route should be driven to make sure there are no obstructions, weather related issues, local detours, etc.
- Removal of entrapped commercial vehicles will depend on the expected duration of the closure.
- If Toll Plaza is unstaffed then consider staffing during diversion to reduce traffic queue / wait times.
- During a prolonged closure or major incident the County EMA may be able to provide water, blankets, gasoline, food, etc. for entrapped motorists.
- The County EMA may be able to provide four wheelers, generators, PCMBs, power tools, etc. to help manage and/or clear the incident area.

| Jurisdiction | Notes |
|-----------------|---------------------------|
| Highway Patrol | OSHP Turnpike Operations |
| ODOT District | District 3 |
| ODOT TMC | Central Office - Columbus |
| City/Village | N/A |
| County Engineer | Erie County Engineer |
| County Sheriff | Erie County Sheriff |
| County EMA | Erie County EMA |
| Township | N/A |



| Gate Location | Direction | Description |
|---------------|-----------|------------------------|
| MP 125.3 | EB | Humm Road Access Drive |



- Access Gate Location
- Primary Diversion Route
- Alternate Diversion Route

Primary Diversion Route

- Exit Ohio Turnpike (I-80/I-90) East at Milepost 125.3
- Turn Right onto Humm Road South (0.2 mi.)
- Turn Right onto Main Road West (0.7 mi.)
- Turn Left onto SR 61 South (1.4 mi.)
- Turn Left onto SR 113 East (11.9 mi.)
- Turn Left onto Baumhart Road North (1.4 mi.)
- Destination Ohio Turnpike Toll Plaza 135 (I-80/I-90) East is on the Left

Alternate Diversion Route

- Exit Ohio Turnpike (I-80/I-90) East at Milepost 125.3
- Turn Left onto Humm Road North (0.6 mi.)
- Turn Left onto Mason Road West (1.2 mi.)
- Turn Right onto SR 61 North (2.7 mi.)
- Turn **Right** onto **SR 2 East** (11.8 mi.)
- Take Exit to Baumhart Road South (0.2 mi.)
- Turn **Right** onto **Baumhart Road South** (2.5 mi.)
- Destination Ohio Turnpike Toll Plaza 135 (I-80/I-90) East is on the Right

- Diversion route is for passenger vehicle use only.
- Diversion route should be driven to make sure there are no obstructions, weather related issues, local detours, etc.
- Removal of entrapped commercial vehicles will depend on the expected duration of the closure.
- If Toll Plaza is unstaffed then consider staffing during diversion to reduce traffic queue / wait times.
- During a prolonged closure or major incident the County EMA may be able to provide water, blankets, gasoline, food, etc. for entrapped motorists.
- The County EMA may be able to provide four wheelers, generators, PCMBs, power tools, etc. to help manage and/or clear the incident area.

| Jurisdiction | Notes | |
|---------------------|---------------------------|--|
| Highway Patrol | OSHP Turnpike Operations | |
| ODOT District | District 3 | |
| ODOT TMC | Central Office - Columbus | |
| City/Village | N/A | |
| | Erie County Engineer | |
| County Engineer | Lorain County Engineer | |
| County Shoriff | Erie County Sheriff | |
| County Sheriff | Lorain County Sheriff | |
| | Erie County EMA | |
| County EMA | Lorain County EMA | |
| Township | N/A | |
| Defer to Annondix D | for contact information | |



OTIC Access Gate Diversion Route I-80/I-90 Eastbound MP 126.3

| Gate Location | Direction | Description |
|---------------|-----------|---------------------------------------|
| MP 126.3 | EB | Main Road / Frailey Road Access Drive |



- Access Gate Location
- Primary Diversion Route
- Alternate Diversion Route

Primary Diversion Route

- Exit Ohio Turnpike (I-80/I-90) East at Milepost 126.3
- Turn Left onto Main Road East (2.3 mi.)
- Turn Left onto SR 113 East (7.7 mi.)
- Turn Left onto Baumhart Road North (1.4 mi.)
- Destination Ohio Turnpike Toll Plaza 135 (I-80/I-90) East is on the Left

Alternate Diversion Route

- Exit Ohio Turnpike (I-80/I-90) East at Milepost 126.3
- Turn Left onto Main Road East (0.1 mi.)
- Turn Left onto Frailey Road North (1.0 mi.)
- Turn Left onto Mason Road West (2.1 mi.)
- Turn **Right** onto **SR 61 North** (2.7 mi.)
- Turn Right onto SR 2 East (11.8 mi.)
- Take Exit to Baumhart Road South (0.2 mi.)
- Turn Right onto Baumhart Road South (2.5 mi.)
- Destination Ohio Turnpike Toll Plaza 135 (I-80/I-90) East is on the Right

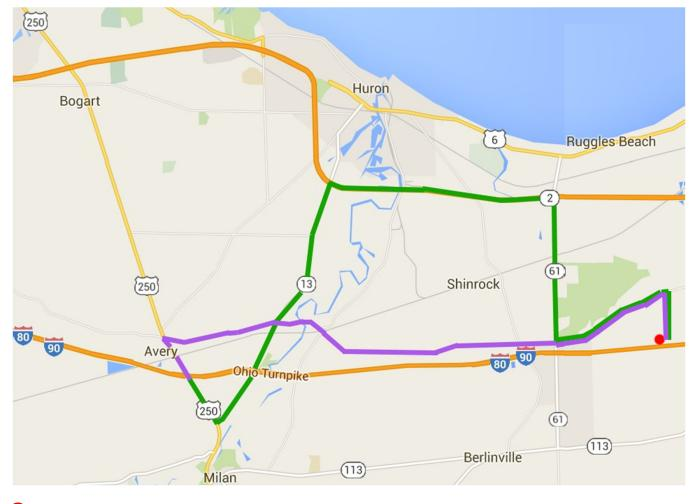
- Diversion route is for passenger vehicle use only.
- Diversion route should be driven to make sure there are no obstructions, weather related issues, local detours, etc.
- Removal of entrapped commercial vehicles will depend on the expected duration of the closure.
- If Toll Plaza is unstaffed then consider staffing during diversion to reduce traffic queue / wait times.
- During a prolonged closure or major incident the County EMA may be able to provide water, blankets, gasoline, food, etc. for entrapped motorists.
- The County EMA may be able to provide four wheelers, generators, PCMBs, power tools, etc. to help manage and/or clear the incident area.

| Jurisdiction | Notes | |
|---------------------|---------------------------|--|
| Highway Patrol | OSHP Turnpike Operations | |
| ODOT District | District 3 | |
| ODOT TMC | Central Office - Columbus | |
| City/Village | N/A | |
| | Erie County Engineer | |
| County Engineer | Lorain County Engineer | |
| County Shoriff | Erie County Sheriff | |
| County Sheriff | Lorain County Sheriff | |
| | Erie County EMA | |
| County EMA | Lorain County EMA | |
| Township | N/A | |
| Defer to Annondix D | for contact information | |



General Play Information

| Gate I | ocation | Direction | Description |
|--------|---------|-----------|---|
| MP | 126.3 | WB | Thorpe Road / Frailey Road Access Drive |



Access Gate Location

- Primary Diversion Route
- Alternate Diversion Route

Primary Diversion Route

- Exit Ohio Turnpike (I-80/I-90) West at Milepost 126.3
- Turn Left onto Frailey Road North (0.9 mi.)
- Turn Left onto Mason Road West (2.1 mi.)
- Turn **Right** onto **SR 61 North** (2.7 mi.)
- Turn Left onto SR 2 West (3.8 mi.)
- Take Exit to SR 13 South (4.8 mi.)
- Take Right onto US 250 West (1.0 mi.)
- Destination Ohio Turnpike Toll Plaza 118 (I-80/I-90) West is on the Right

Alternate Diversion Route

- Exit Ohio Turnpike (I-80/I-90) West at Milepost 126.3
- Turn Left onto Frailey Road North (0.9 mi.)
- Turn Left onto Mason Road West (9.1 mi.)
- Turn Left onto US 250 East (0.5 mi.)
- Destination Ohio Turnpike Toll Plaza 118 (I-80/I-90) West is on the Right

- Diversion route is for passenger vehicle use only.
- Diversion route should be driven to make sure there are no obstructions, weather related issues, local detours, etc.
- Removal of entrapped commercial vehicles will depend on the expected duration of the closure.
- If Toll Plaza is unstaffed then consider staffing during diversion to reduce traffic queue / wait times.
- During a prolonged closure or major incident the County EMA may be able to provide water, blankets, gasoline, food, etc. for entrapped motorists.
- The County EMA may be able to provide four wheelers, generators, PCMBs, power tools, etc. to help manage and/or clear the incident area.

| Jurisdiction | Notes |
|-----------------|---------------------------|
| Highway Patrol | OSHP Turnpike Operations |
| ODOT District | District 3 |
| ODOT TMC | Central Office - Columbus |
| City/Village | N/A |
| County Engineer | Erie County Engineer |
| County Sheriff | Erie County Sheriff |
| County EMA | Erie County EMA |
| Township | N/A |



OTIC Access Gate Diversion Route I-80/I-90 Eastbound MP 139.5

| Gate Location | Direction | Description |
|---------------|-----------|---|
| MP 139.5 | EB | Vermillion Valley Service Plaza Back Gate |



- Access Gate Location
 - Primary Diversion Route
- Alternate Diversion Route

Primary Diversion Route

- Exit Ohio Turnpike (I-80/I-90) East at Milepost 139.5
- Turn Right onto SR 58 South (0.3 mi.)
- Destination Ohio Turnpike Toll Plaza 140 (I-80/I-90) East is on the Left

Closure Notes

- Diversion route is for passenger vehicle use only.
- Diversion route should be driven to make sure there are no obstructions, weather related issues, local detours, etc.
- Removal of entrapped commercial vehicles will depend on the expected duration of the closure.
- If Toll Plaza is unstaffed then consider staffing during diversion to reduce traffic queue / wait times.
- During a prolonged closure or major incident the County EMA may be able to provide water, blankets, gasoline, food, etc. for entrapped motorists.
- The County EMA may be able to provide four wheelers, generators, PCMBs, power tools, etc. to help manage and/or clear the incident area.

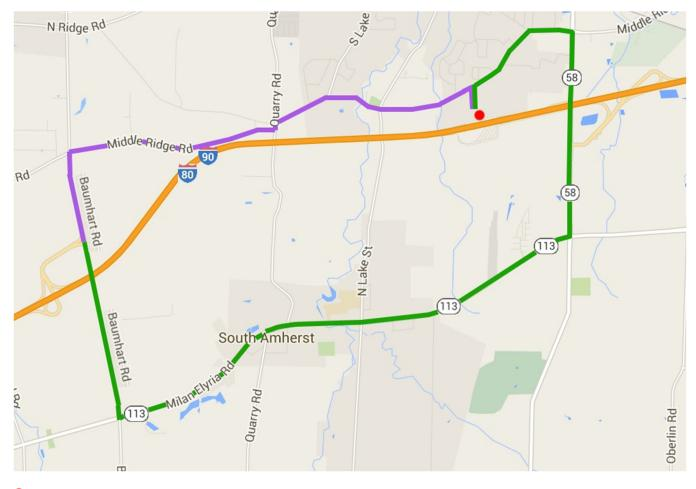
Emergency Closure Notification List

| Jurisdiction | Notes |
|-----------------|---------------------------|
| Highway Patrol | OSHP Turnpike Operations |
| ODOTDistrict | District 3 |
| ODOT TMC | Central Office - Columbus |
| City/Village | Amherst PD |
| County Engineer | Lorain County Engineer |
| County Sheriff | Lorain County Sheriff |
| County EMA | Lorain County EMA |
| Township | N/A |



OTIC Access Gate Diversion Route I-80/I-90 Westbound MP 139.5

| Gate Location | Direction | Description |
|---------------|-----------|--------------------------------------|
| MP 139.5 | WB | Middle Ridge Service Plaza Back Gate |



- Access Gate Location
 Primary Diversion Route
- Alternate Diversion Route

Primary Diversion Route

- Exit Ohio Turnpike (I-80/I-90) West at Milepost 139.5
- Turn Right onto Middle Ridge Road East (0.9 mi.)
- Turn Right onto SR 58 South (1.5 mi.)
- Turn Right onto SR 113 West (3.7 mi.)
- Turn Right onto Baumhart Road North (1.3 mi.)
- Destination Ohio Turnpike Toll Plaza 135 (I-80/I-90) West is on the Left

Alternate Diversion Route

- Exit Ohio Turnpike (I-80/I-90) West at Milepost 139.5
- Turn Left onto Middle Ridge Road West (1.6 mi.)
- Turn Left onto Quary Road South (200 feet)
- Turn Right onto Middle Ridge Road West (1.6 mi.)
- Turn Left onto Baumhart Road South (0.6 mi.)
- Destination Ohio Turnpike Toll Plaza 135 (I-80/I-90) West is on the Right

- Diversion route is for passenger vehicle use only.
- Diversion route should be driven to make sure there are no obstructions, weather related issues, local detours, etc.
- Removal of entrapped commercial vehicles will depend on the expected duration of the closure.
- If Toll Plaza is unstaffed then consider staffing during diversion to reduce traffic queue / wait times.
- During a prolonged closure or major incident the County EMA may be able to provide water, blankets, gasoline, food, etc. for entrapped motorists.
- The County EMA may be able to provide four wheelers, generators, PCMBs, power tools, etc. to help manage and/or clear the incident area.

| Jurisdiction | Notes | |
|------------------------------|---|--|
| Highway Patrol | OSHP Turnpike Operations | |
| ODOT District | District 3 | |
| ODOT TMC | ODOT TMC Central Office - Columbus | |
| Citu/Villaga | Amherst PD | |
| City/Village | Village of South Amherst PD (only notify if Primary Diversion is in effect) | |
| County Engineer | County Engineer Lorain County Engineer | |
| County Sheriff | Lorain County Sheriff | |
| County EMA Lorain County EMA | | |
| Township | N/A | |

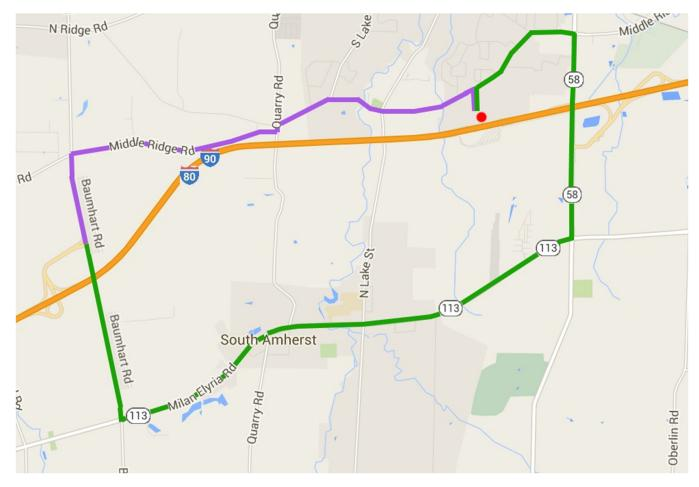


OTIC Access Gate Diversion Route

I-80/I-90 Westbound MP 139.75

General Play Information

| Gate Location | Direction | Description |
|---------------|-----------|--|
| MP 139.75 | WB | Lancer Drive Access Drive (Locked Manual Gate) |



Access Gate Location
 Primary Diversion Route
 Alternate Diversion Route

Primary Diversion Route

- Exit Ohio Turnpike (I-80/I-90) West at Milepost 139.75
- Turn Right onto Middle Ridge Road East (0.7 mi.)
- Turn Right onto SR 58 South (1.5 mi.)
- Turn Right onto SR 113 West (3.7 mi.)
- Turn Right onto Baumhart Road North (1.3 mi.)
- Destination Ohio Turnpike Toll Plaza 135 (I-80/I-90) West is on the Left

Alternate Diversion Route

- Exit Ohio Turnpike (I-80/I-90) West at Milepost 139.75
- Turn Left onto Middle Ridge Road West (1.8 mi.)
- Turn Left onto Quary Road South (200 feet)
- Turn Right onto Middle Ridge Road West (1.6 mi.)
- Turn Left onto Baumhart Road South (0.6 mi.)
- Destination Ohio Turnpike Toll Plaza 135 (I-80/I-90) West is on the Right

- Diversion route is for passenger vehicle use only.
- Diversion route should be driven to make sure there are no obstructions, weather related issues, local detours, etc.
- Removal of entrapped commercial vehicles will depend on the expected duration of the closure.
- If Toll Plaza is unstaffed then consider staffing during diversion to reduce traffic queue / wait times.
- During a prolonged closure or major incident the County EMA may be able to provide water, blankets, gasoline, food, etc. for entrapped motorists.
- The County EMA may be able to provide four wheelers, generators, PCMBs, power tools, etc. to help manage and/or clear the incident area.

| Jurisdiction | Notes | |
|--|---|--|
| Highway Patrol | OSHP Turnpike Operations | |
| ODOT District District 3 | | |
| ODOT TMC | ODOT TMC Central Office - Columbus | |
| City/Villago | Amherst PD | |
| City/Village | Village of South Amherst PD (only notify if Primary Diversion is in effect) | |
| County Engineer Lorain County Engineer | | |
| County Sheriff Lorain County Sheriff | | |
| County EMA Lorain County EMA | | |
| Township | N/A | |



OTIC Access Gate Diversion Route I-80/I-90 Eastbound MP 139.9

| Gate Location | Direction | Description |
|---------------|-----------|---|
| MP 139.9 | EB | SR 58 Access Drive (Locked Manual Gate) |



- Access Gate Location
 - Primary Diversion Route
- Alternate Diversion Route

Primary Diversion Route

- Exit Ohio Turnpike (I-80/I-90) East at Milepost 139.5
- Turn Right onto SR 58 South (0.3 mi.)
- Destination Ohio Turnpike Toll Plaza 140 (I-80/I-90) East is on the Left

Closure Notes

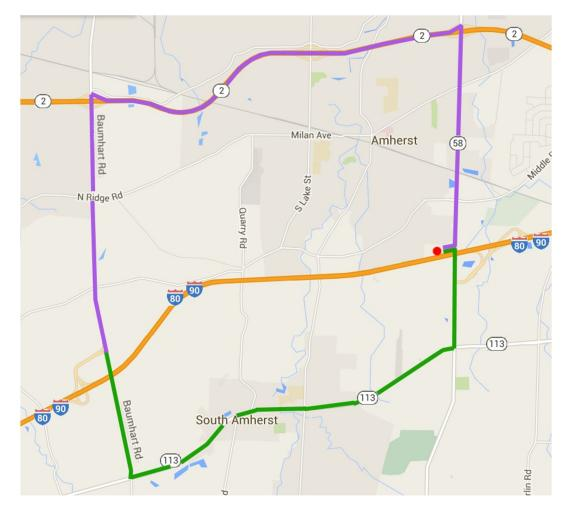
- Diversion route is for passenger vehicle use only.
- Diversion route should be driven to make sure there are no obstructions, weather related issues, local detours, etc.
- Removal of entrapped commercial vehicles will depend on the expected duration of the closure.
- If Toll Plaza is unstaffed then consider staffing during diversion to reduce traffic queue / wait times.
- During a prolonged closure or major incident the County EMA may be able to provide water, blankets, gasoline, food, etc. for entrapped motorists.
- The County EMA may be able to provide four wheelers, generators, PCMBs, power tools, etc. to help manage and/or clear the incident area.

Emergency Closure Notification List

| Jurisdiction | Notes | |
|-----------------|---------------------------|--|
| Highway Patrol | OSHP Turnpike Operations | |
| ODOTDistrict | District 3 | |
| ODOT TMC | Central Office - Columbus | |
| City/Village | Amherst PD | |
| County Engineer | Lorain County Engineer | |
| County Sheriff | Lorain County Sheriff | |
| County EMA | Lorain County EMA | |
| Township | N/A | |



| Gate Location | Direction | Description |
|---------------|-----------|--------------------|
| MP 140.0 | WB | SR 58 Access Drive |



- Access Gate Location
 - Primary Diversion Route
- Alternate Diversion Route

Primary Diversion Route

- Exit Ohio Turnpike (I-80/I-90) West at Milepost 140.1
- Turn Right onto SR 58 South (0.5 mi.)
- Turn Right onto SR 113 West (3.7 mi.)
- Turn **Right** onto **Baumhart Road North** (1.3 mi.)
- Destination Ohio Turnpike Toll Plaza 135 (I-80/I-90) West is on the Left

Alternate Diversion Route

- Exit Ohio Turnpike (I-80/I-90) West at Milepost 140.1
- Turn Left onto SR 58 North (2.3 mi.)
- Take Ramp to SR 2 West (4.1 mi.)
- Take Exit to Baumhart Road South (0.2 mi.)
- Turn Left onto Baumhart Road South (2.5 mi.)
- Destination Ohio Turnpike Toll Plaza 135 (I-80/I-90) West is on the Right

- Diversion route is for passenger vehicle use only.
- Diversion route should be driven to make sure there are no obstructions, weather related issues, local detours, etc.
- Removal of entrapped commercial vehicles will depend on the expected duration of the closure.
- If Toll Plaza is unstaffed then consider staffing during diversion to reduce traffic queue / wait times.
- During a prolonged closure or major incident the County EMA may be able to provide water, blankets, gasoline, food, etc. for entrapped motorists.
- The County EMA may be able to provide four wheelers, generators, PCMBs, power tools, etc. to help manage and/or clear the incident area.

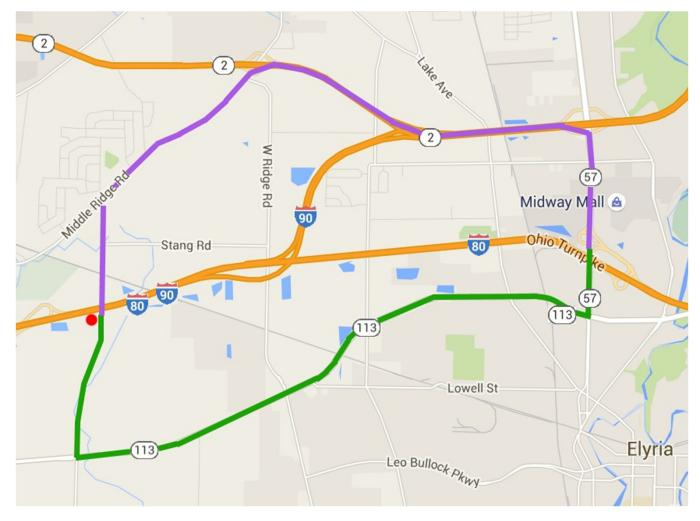
| Jurisdiction | Notes |
|--|---|
| Highway Patrol | OSHP Turnpike Operations |
| ODOT District District 3 | |
| ODOT TMC Central Office - Columbus | |
| City///illege | Amherst PD |
| City/Village | Village of South Amherst PD (only notify if Primary Diversion is in effect) |
| County Engineer Lorain County Engineer | |
| County Sheriff Lorain County Sheriff | |
| County EMA Lorain County EMA | |
| Township | N/A |



OTIC Access Gate Diversion Route I-80/I-90 Eastbound MP 141.1

General Play Information

| Gate Location | Direction | Description |
|---------------|-----------|---|
| MP 141.1 | EB | Amherst Maintenance Building Access Drive |



Access Gate Location
 Primary Diversion Route

Alternate Diversion Route

Primary Diversion Route

- Exit Ohio Turnpike (I-80/I-90) East at Milepost 141.1
- Turn Right onto Oberlin Road South (1.2 mi.)
- Turn Left onto SR 113 East (4.4 mi.)
- Turn Left onto SR 57 North (0.4 mi.)
- Destination Ohio Turnpike Toll Plaza 145 (I-80) East is on the Right

Alternate Diversion Route

- Exit Ohio Turnpike (I-80/I-90) East at Milepost 141.1
- Turn Left onto Oberlin Road North (0.9 mi.)
- Turn **Right** onto **Middle Ridge Road East** (3.0 mi.)
- Take Ramp to SR 2 East (2.5 mi.)
- Take Exit 145A to SR 57 South (0.3 mi.)
- Turn **Right** onto **SR 57 South** (0.7 mi.)
- Destination Ohio Turnpike Toll Plaza 145 (I-80) East is on the Right

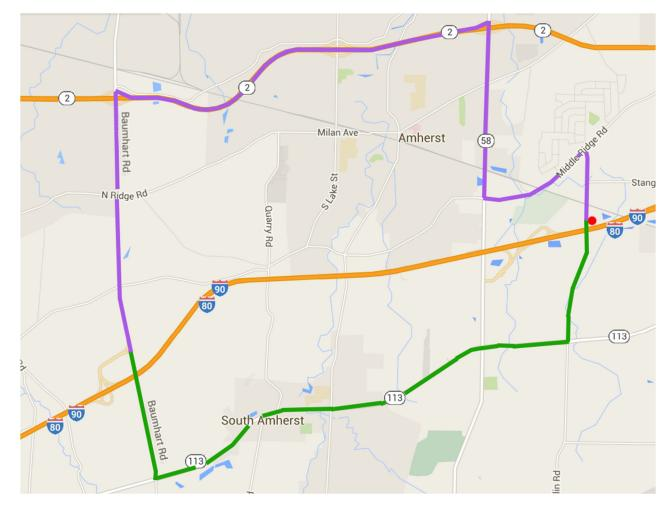
- Diversion route is for passenger vehicle use only.
- Diversion route should be driven to make sure there are no obstructions, weather related issues, local detours, etc.
- Removal of entrapped commercial vehicles will depend on the expected duration of the closure.
- If Toll Plaza is unstaffed then consider staffing during diversion to reduce traffic queue / wait times.
- During a prolonged closure or major incident the County EMA may be able to provide water, blankets, gasoline, food, etc. for entrapped motorists.
- The County EMA may be able to provide four wheelers, generators, PCMBs, power tools, etc. to help manage and/or clear the incident area.

| Jurisdiction | Notes | |
|--|--|--|
| Highway Patrol | OSHP Turnpike Operations | |
| ODOT District District 3 | | |
| ODOT TMC Central Office - Columbus | | |
| City/\/illogo | Amherst PD (only notify if Alternate Diversion is in effect) | |
| City/Village | Elyria PD | |
| County Engineer Lorain County Engineer | | |
| County Sheriff Lorain County Sheriff | | |
| County EMA Lorain County EMA | | |
| Township | N/A | |



OTIC Access Gate Diversion Route I-80/I-90 Westbound MP 141.3

| Gate Location | Direction | Description |
|---------------|-----------|---|
| MP 141.3 | WB | Amherst Maintenance Building Access Drive |



- Access Gate Location
- Primary Diversion Route
- Alternate Diversion Route

Primary Diversion Route

- Exit Ohio Turnpike (I-80/I-90) West at Milepost 141.3
- Turn Right onto Oberlin Road South (1.4 mi.)
- Turn **Right** onto **SR 113 West** (4.7 mi.)
- Turn **Right** onto **Baumhart Road North** (1.3 mi.)
- Destination Ohio Turnpike Toll Plaza 135 (I-80/I-90) West is on the Left

Alternate Diversion Route

- Exit Ohio Turnpike (I-80/I-90) West at Milepost 141.3
- Turn Left onto Oberlin Road North (0.8 mi.)
- Turn Left onto Middle Ridge Road West (1.2 mi.)
- Turn Right onto SR 58 North (2.3 mi.)
- Take Ramp to SR 2 West (4.1 mi.)
- Take Exit to Baumhart Road South (0.2 mi.)
- Turn Left onto Baumhart Road South (2.5 mi.)
- Destination Ohio Turnpike Toll Plaza 135 (I-80/I-90) West is on the Right

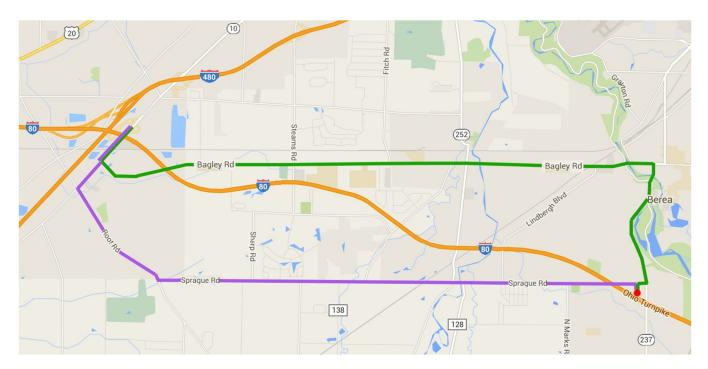
- Diversion route is for passenger vehicle use only.
- Diversion route should be driven to make sure there are no obstructions, weather related issues, local detours, etc.
- Removal of entrapped commercial vehicles will depend on the expected duration of the closure.
- If Toll Plaza is unstaffed then consider staffing during diversion to reduce traffic queue / wait times.
- During a prolonged closure or major incident the County EMA may be able to provide water, blankets, gasoline, food, etc. for entrapped motorists.
- The County EMA may be able to provide four wheelers, generators, PCMBs, power tools, etc. to help manage and/or clear the incident area.

| Jurisdiction | Notes | |
|--------------------------------------|---|--|
| Highway Patrol | OSHP Turnpike Operations | |
| ODOT District District 3 | | |
| ODOT TMC | Central Office - Columbus | |
| Citu/Villaga | Amherst PD (only notify if Alternate Diversion is in effect) | |
| City/Village | Village of South Amherst PD (only notify if Primary Diversion is in effect) | |
| County Engineer | County Engineer Lorain County Engineer | |
| County Sheriff Lorain County Sheriff | | |
| County EMA Lorain County EMA | | |
| Township | N/A | |



OTIC Access Gate Diversion Route I-80 Westbound MP 159.4

| Gate Location | Direction | Description |
|---------------|-----------|---|
| MP 159.4 | WB | OTIC Administration Building Access Drive |



- Access Gate Location
 - Primary Diversion Route
- Alternate Diversion Route

Primary Diversion Route

- Exit Ohio Turnpike (I-80) West at Milepost 159.4
- Turn Left onto SR 237 North (1.7 mi.)
- Turn Left onto Bagley Road West (7.1 mi.)
- Turn **Right** onto **Lorain Road East** (0.5 mi.)
- Destination Ohio Turnpike Toll Plaza 152 (I-80) West is on the Right

Alternate Diversion Route

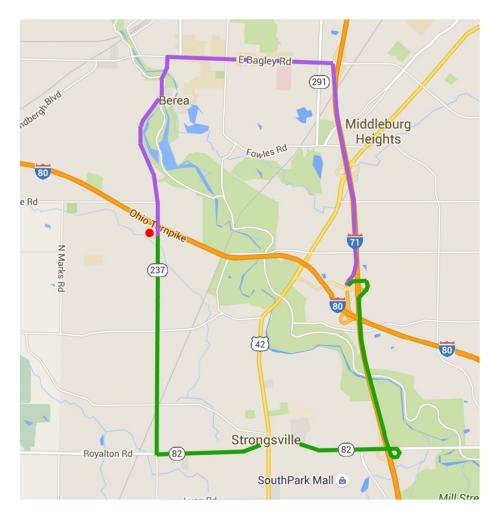
- Exit Ohio Turnpike (I-80) West at Milepost 159.4
- Turn Left onto Sprague Road West (6.0 mi.)
- Turn **Right** onto **Root Road North** (1.6 mi.)
- Turn Right onto Lorain Road East (0.9 mi.)
- Destination Ohio Turnpike Toll Plaza 152 (I-80) West is on the Right

- Diversion route is for passenger vehicle use only.
- Diversion route should be driven to make sure there are no obstructions, weather related issues, local detours, etc.
- Removal of entrapped commercial vehicles will depend on the expected duration of the closure.
- If Toll Plaza is unstaffed then consider staffing during diversion to reduce traffic queue / wait times.
- During a prolonged closure or major incident the County EMA may be able to provide water, blankets, gasoline, food, etc. for entrapped motorists.
- The County EMA may be able to provide four wheelers, generators, PCMBs, power tools, etc. to help manage and/or clear the incident area.

| Jurisdiction | Notes | |
|---|--|--|
| Highway Patrol | OSHP Turnpike Operations | |
| ODOT District | District 3 | |
| ODOT TMC | Central Office - Columbus | |
| | North Ridgeville PD | |
| City/Village | Olmsted Falls PD (only notify if Primary Diversion is in effect) | |
| | Berea PD | |
| County Engineer | County Engineer Lorain County Engineer | |
| County Sheriff | Lorain County Sheriff | |
| | Cuyahoga County EMA | |
| County EMA | Lorain County EMA | |
| Township | Township N/A | |
| Pofer to Appendix B for contact information | | |



| Gate Location | Direction | Description |
|---------------|-----------|---|
| MP 159.5 | EB | OTIC Administration Building Access Drive |



- Access Gate Location
 - Primary Diversion Route
- Alternate Diversion Route

Primary Diversion Route

- Exit Ohio Turnpike (I-80) East at Milepost 159.5
- Turn Right onto SR 237 South (2.5 mi.)
- Turn Left onto SR 82 East (2.5 mi.)
- Take **Ramp** to **I-71 North** (1.7 mi.)
- Take Exit 233 to Ohio Turnpike Toll Plaza 161 (I-80) East is on the Right

Alternate Diversion Route

- Exit Ohio Turnpike (I-80) East at Milepost 159.5
- Turn Left onto SR 237 North (1.7 mi.)
- Turn **Right** onto **Bagley Road East** (1.7 mi.)
- Take Ramp to I-71 South (2.1 mi.)
- Take Exit 233 to Ohio Turnpike Toll Plaza 161 (I-80) East is on the Right

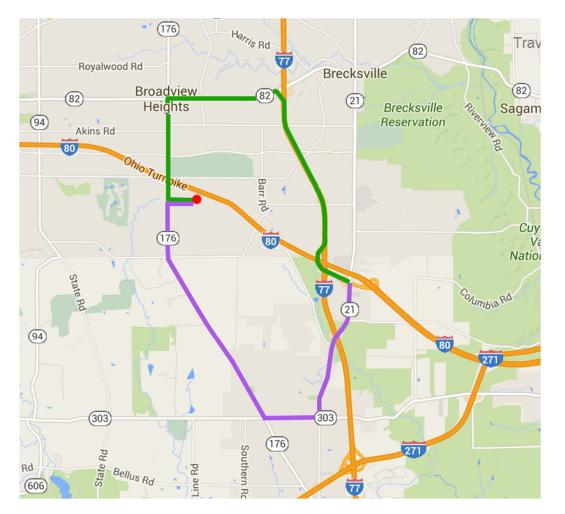
- Diversion route is for passenger vehicle use only.
- Diversion route should be driven to make sure there are no obstructions, weather related issues, local detours, etc.
- Removal of entrapped commercial vehicles will depend on the expected duration of the closure.
- If Toll Plaza is unstaffed then consider staffing during diversion to reduce traffic queue / wait times.
- During a prolonged closure or major incident the County EMA may be able to provide water, blankets, gasoline, food, etc. for entrapped motorists.
- The County EMA may be able to provide four wheelers, generators, PCMBs, power tools, etc. to help manage and/or clear the incident area.

| Jurisdiction | Notes |
|--------------------------------|---|
| Highway Patrol | OSHP Turnpike Operations |
| ODOT District | District 12 |
| ODOT TMC | Central Office - Columbus |
| City///illege | Berea PD |
| City/Village | Strongsville PD (only notify if Primary Diversion is in effect) |
| County Engineer | N/A |
| County Sheriff | N/A |
| County EMA Cuyahoga County EMA | |
| Township | N/A |



OTIC Access Gate Diversion Route I-80 Eastbound MP 170.1

| Gate Location | Direction | Description |
|---------------|-----------|---------------------------------|
| MP 170.1 | EB | Towpath Service Plaza Back Gate |



- Access Gate Location
 - Primary Diversion Route
- Alternate Diversion Route

Primary Diversion Route

- Exit Ohio Turnpike (I-80) East at Milepost 170.1
- Turn Right onto SR 176 North (1.6 mi.)
- Turn Right onto SR 82 East (1.7 mi.)
- Take Ramp to I-77 South (2.4 mi.)
- Take Exit 146 to Ohio Turnpike Toll Plaza 173 (I-80) East is on the Right

Alternate Diversion Route

- Exit Ohio Turnpike (I-80) East at Milepost 170.1
- Turn Left onto SR 176 South (4.0 mi.)
- Turn Left onto SR 303 East (0.9 mi.)
- Turn Left onto Brecksville Road North (2.2 mi.)
- Destination Ohio Turnpike Toll Plaza 173 (I-80) East is on the Left

- Diversion route is for passenger vehicle use only.
- Diversion route should be driven to make sure there are no obstructions, weather related issues, local detours, etc.
- Removal of entrapped commercial vehicles will depend on the expected duration of the closure.
- If Toll Plaza is unstaffed then consider staffing during diversion to reduce traffic queue / wait times.
- During a prolonged closure or major incident the County EMA may be able to provide water, blankets, gasoline, food, etc. for entrapped motorists.
- The County EMA may be able to provide four wheelers, generators, PCMBs, power tools, etc. to help manage and/or clear the incident area.

| Jurisdiction | Notes | |
|---|---|--|
| Highway Patrol | OSHP Turnpike Operations | |
| ODOT District | District 12 | |
| ODOT DISTICT | District 4 | |
| ODOT TMC | Central Office - Columbus | |
| City///illogo | Broadview Heights PD | |
| City/Village | Village of Richfield PD (only notify if Alternate Diversion is in effect) | |
| County Engineer Summit County Engineer | | |
| County Sheriff Summit County Sheriff | | |
| | Cuyahoga County EMA | |
| County EMA | Summit County EMA | |
| Township | N/A | |
| Pofer to Appendix B for contact information | | |



OTIC Access Gate Diversion Route I-80 Westbound MP 170.1

| Gate Location | n Direction | Description |
|---------------|-------------|-------------------------------------|
| MP 170.1 | WB | Great Lakes Service Plaza Back Gate |



- Access Gate Location
- Primary Diversion Route
- Alternate Diversion Route

Primary Diversion Route

- Exit Ohio Turnpike (I-80) West at Milepost 170.1
- Turn Left onto East Edgerton Road West (0.6 mi.)
- Turn Right onto SR 176 North (1.6 mi.)
- Turn Left onto SR 82 West (6.4 mi.)
- Take **Ramp** to **I-71 North** (1.7 mi.)
- Take Exit 233 to Ohio Turnpike Toll Plaza 161 (I-80) East is on the Right

Alternate Diversion Route

- Exit Ohio Turnpike (I-80) West at Milepost 170.1
- Turn Left onto East Edgerton Road West (0.6 mi.)
- Turn **Right** onto **SR 176 North** (1.6 mi.)
- Turn **Right** onto **SR 82 East** (1.9 mi.)
- Take **Ramp** to **I-77 North** (5.7 mi.)
- Take Exit 156 to I-480 West (1.0 mi.)
- Continue onto I-480 West (18.0 mi.)
- Continue Straight to Ohio Turnpike Toll Plaza 151 (I-80) West

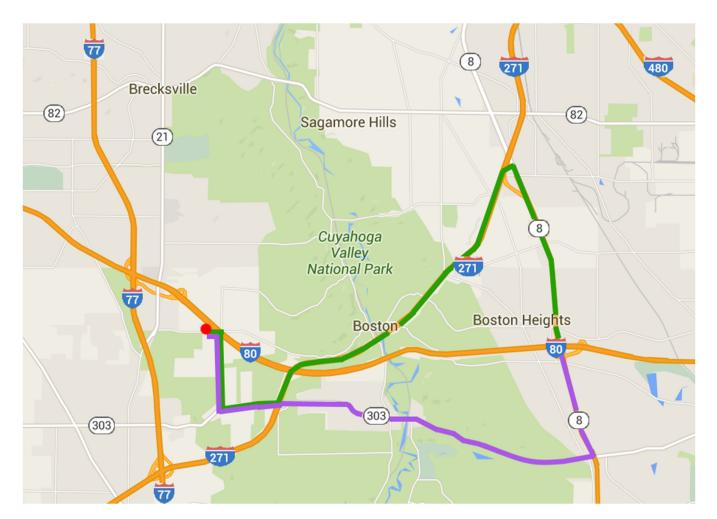
- Diversion route is for passenger vehicle use only.
- Diversion route should be driven to make sure there are no obstructions, weather related issues, local detours, etc.
- Removal of entrapped commercial vehicles will depend on the expected duration of the closure.
- If Toll Plaza is unstaffed then consider staffing during diversion to reduce traffic queue / wait times.
- During a prolonged closure or major incident the County EMA may be able to provide water, blankets, gasoline, food, etc. for entrapped motorists.
- The County EMA may be able to provide four wheelers, generators, PCMBs, power tools, etc. to help manage and/or clear the incident area.

| Jurisdiction | Notes | |
|-----------------|---|--|
| Highway Patrol | OSHP Turnpike Operations | |
| ODOT District | District 12 | |
| ODOT TMC | Central Office - Columbus | |
| | Broadview Heights PD | |
| City/Village | Strongsville PD (only notify if Primary Diversion is in effect) | |
| | North Royalton PD (only notify if Primary Diversion is in effect) | |
| County Engineer | er N/A | |
| County Sheriff | N/A | |
| County EMA | Cuyahoga County EMA | |
| Township | N/A | |



OTIC Access Gate Diversion Route I-80 Eastbound MP 173.9

| Gate Location | Direction | Description |
|---------------|-----------|--|
| MP 173.9 | EB | Boston Maintenance Building Access Drive |



- Access Gate Location
- Primary Diversion Route
- Alternate Diversion Route

Primary Diversion Route

- Exit Ohio Turnpike (I-80) East at Milepost 173.9
- Turn Left onto Boston Mills Road East (0.1 mi.)
- Turn **Right** onto **Black Road South** (1.2 mi.)
- Turn Left onto SR 303 East (1.0 mi.)
- Take Ramp to I-271 North (5.6 mi.)
- Take Exit 18 to SR 8 East (0.3 mi.)
- Turn Right onto SR 8 East (2.9 mi.)
- Take Exit 14B to Ohio Turnpike Toll Plaza 180 (I-80) East

Alternate Diversion Route

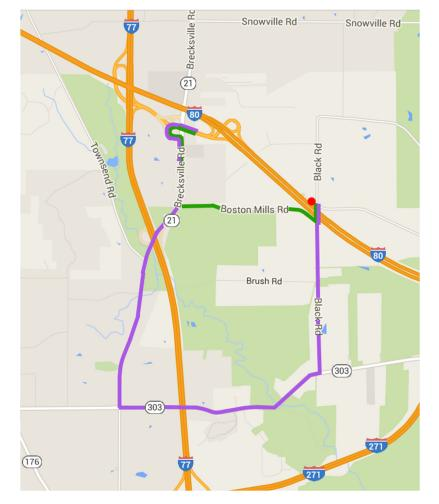
- Exit Ohio Turnpike (I-80) East at Milepost 173.9
- Turn Left onto Boston Mills Road East (0.1 mi.)
- Turn **Right** onto **Black Road South** (1.2 mi.)
- Turn Left onto SR 303 East (6.3 mi.)
- Take **Ramp** to **SR 8 North** (1.6 mi.)
- Take Exit 14B to Ohio Turnpike Toll Plaza 180 (I-80) East

- Diversion route is for passenger vehicle use only.
- Diversion route should be driven to make sure there are no obstructions, weather related issues, local detours, etc.
- Removal of entrapped commercial vehicles will depend on the expected duration of the closure.
- If Toll Plaza is unstaffed then consider staffing during diversion to reduce traffic queue / wait times.
- During a prolonged closure or major incident the County EMA may be able to provide water, blankets, gasoline, food, etc. for entrapped motorists.
- The County EMA may be able to provide four wheelers, generators, PCMBs, power tools, etc. to help manage and/or clear the incident area.

| Jurisdiction | Notes | |
|--|---|--|
| Highway Patrol | OSHP Turnpike Operations | |
| ODOT District | District 4 | |
| ODOT TMC | Central Office - Columbus | |
| City// /illogo | Village of Peninsula PD (only notify if Alternate Diversion is in effect) | |
| City/Village | Village of Boston Heights PD | |
| County Engineer Summit County Engineer | | |
| County Sheriff | Summit County Sheriff | |
| County EMA Summit County EMA | | |
| Township | Township Richfield Township (Village of Richfield PD) | |



| Gate Loca | tion Directio | on Description |
|-----------|---------------|--|
| MP 173. | 9 WB | Boston Maintenance Building Access Drive |



- Access Gate Location
 - Primary Diversion Route
 - Alternate Diversion Route

Primary Diversion Route

- Exit Ohio Turnpike (I-80) West at Milepost 173.9
- Turn Right onto Black Road South (0.1 mi.)
- Turn Right onto Boston Mills Road West (1.2 mi.)
- Turn **Right** onto **SR 21 North** (0.5 mi.)
- Destination Ohio Turnpike Toll Plaza 173 (I-80) West is on the Left

Alternate Diversion Route

- Exit Ohio Turnpike (I-80) West at Milepost 173.9
- Turn **Right** onto **Black Road South** (1.3 mi.)
- Turn Right onto SR 303 West (1.6 mi.)
- Turn Right onto Brecksville Road North (2.2 mi.)
- Destination Ohio Turnpike Toll Plaza 173 (I-80) West is on the Left

Closure Notes

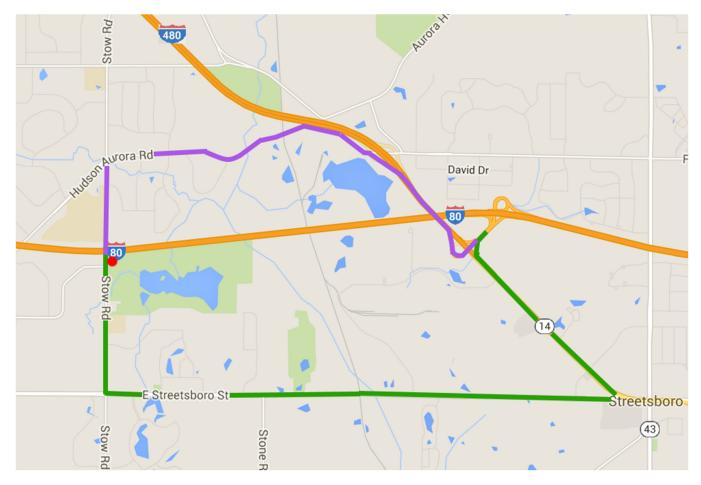
- Diversion route is for passenger vehicle use only.
- Diversion route should be driven to make sure there are no obstructions, weather related issues, local detours, etc.
- Removal of entrapped commercial vehicles will depend on the expected duration of the closure.
- If Toll Plaza is unstaffed then consider staffing during diversion to reduce traffic queue / wait times.
- During a prolonged closure or major incident the County EMA may be able to provide water, blankets, gasoline, food, etc. for entrapped motorists.
- The County EMA may be able to provide four wheelers, generators, PCMBs, power tools, etc. to help manage and/or clear the incident area.

Emergency Closure Notification List

| Jurisdiction | Notes | |
|-----------------|---------------------------|--|
| Highway Patrol | OSHP Turnpike Operations | |
| ODOTDistrict | District 4 | |
| ODOT TMC | Central Office - Columbus | |
| City/Village | Village of Richfield PD | |
| County Engineer | Summit County Engineer | |
| County Sheriff | Summit County Sheriff | |
| County EMA | Summit County EMA | |
| Township | N/A | |



| Gate Location | Direction | Description |
|---------------|-----------|------------------------|
| MP 184.8 | EB | Stow Road Access Drive |



- Access Gate Location
 Primary Diversion Route
- Alternate Diversion Route

Primary Diversion Route

- Exit Ohio Turnpike (I-80) East at Milepost 184.8
- Turn Left onto Stow Road South (0.9 mi.)
- Turn Left onto SR 303 East (3.2 mi.)
- Turn Left onto SR 14 West (1.2 mi.)
- Destination Ohio Turnpike Toll Plaza 187 (I-80) East is on the Right

Alternate Diversion Route

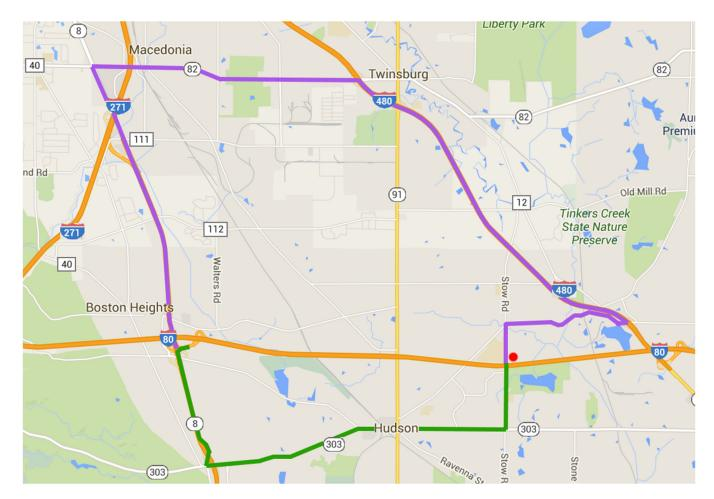
- Exit Ohio Turnpike (I-80) East at Milepost 184.8
- Turn **Right** onto **Stow Road North** (0.6 mi.)
- Turn Right onto Hudson Aurora Road East (1.8 mi.)
- Take Ramp to I-480 East / SR 14 East (0.7 mi.)
- Take Exit 42 to Ohio Turnpike Toll Plaza 187 (I-80) East

- Diversion route is for passenger vehicle use only.
- Diversion route should be driven to make sure there are no obstructions, weather related issues, local detours, etc.
- Removal of entrapped commercial vehicles will depend on the expected duration of the closure.
- If Toll Plaza is unstaffed then consider staffing during diversion to reduce traffic queue / wait times.
- During a prolonged closure or major incident the County EMA may be able to provide water, blankets, gasoline, food, etc. for entrapped motorists.
- The County EMA may be able to provide four wheelers, generators, PCMBs, power tools, etc. to help manage and/or clear the incident area.

| Jurisdiction | Notes | |
|-----------------|---------------------------|--|
| Highway Patrol | OSHP Turnpike Operations | |
| ODOTDistrict | District 4 | |
| ODOT TMC | Central Office - Columbus | |
| City/\/illogo | Streetsboro PD | |
| City/Village | Hudson PD | |
| County Engineer | Summit County Engineer | |
| County Engineer | Portage County Engineer | |
| County Shoriff | Summit County Sheriff | |
| County Sheriff | Portage County Sheriff | |
| | Summit County EMA | |
| County EMA | Portage County EMA | |
| Township | N/A | |



| Gate Location | Direction | Description |
|---------------|-----------|------------------------|
| MP 184.8 | WB | Stow Road Access Drive |



- Access Gate Location
 - Primary Diversion Route
 - Alternate Diversion Route

Primary Diversion Route

- Exit Ohio Turnpike (I-80) West at Milepost 184.8
- Turn Left onto Stow Road South (0.9 mi.)
- Turn Right onto SR 303 West (4.2 mi.)
- Take **Ramp** to **SR 8 North** (1.6 mi.)
- Take Exit 14B to Ohio Turnpike Toll Plaza 180 (I-80) West

Alternate Diversion Route

- Exit Ohio Turnpike (I-80) West at Milepost 184.8
- Turn **Right** onto **Stow Road North** (0.5 mi.)
- Turn **Right** onto **Hudson Aurora Road East** (1.8 mi.)
- Take Ramp to I-480 West / SR 14 West (5.2 mi.)
- Take Exit 36 to SR 82 West (0.2 mi.)
- Turn Left onto SR 82 West (3.8 mi.)
- Turn Left onto SR 8 South (3.9 mi.)
- Take Exit 14B to Ohio Turnpike Toll Plaza 180 (I-80) West

- Diversion route is for passenger vehicle use only.
- Diversion route should be driven to make sure there are no obstructions, weather related issues, local detours, etc.
- Removal of entrapped commercial vehicles will depend on the expected duration of the closure.
- If Toll Plaza is unstaffed then consider staffing during diversion to reduce traffic queue / wait times.
- During a prolonged closure or major incident the County EMA may be able to provide water, blankets, gasoline, food, etc. for entrapped motorists.
- The County EMA may be able to provide four wheelers, generators, PCMBs, power tools, etc. to help manage and/or clear the incident area.

| Jurisdiction | Notes | |
|-----------------|--|--|
| Highway Patrol | OSHP Turnpike Operations | |
| ODOT District | District 4 | |
| ODOT TMC | Central Office - Columbus | |
| | Streetsboro PD | |
| City/Villago | Hudson PD (only notify if Primary Diversion is in effect) | |
| City/Village | Macedonia PD (only notify if Alternate Diversion is in effect) | |
| | Twinsburg PD (only notify if Alternate Diversion is in effect) | |
| County Engineer | Summit County Engineer (only notify if Alternate Diversion is in effect) | |
| County Engineer | Portage County Engineer | |
| County Shoriff | Summit County Sheriff (only notify if Alternate Diversion is in effect) | |
| County Sheriff | Portage County Sheriff | |
| | Summit County EMA (only notify if Alternate Diversion is in effect) | |
| County EMA | Portage County EMA | |
| Township N/A | | |



| Gate Location | Direction | Description |
|---------------|-----------|--------------------------------------|
| MP 197.0 | EB | Brady's Leap Service Plaza Back Gate |



- •
- Access Gate Location Primary Diversion Route
- Alternate Diversion Route

Primary Diversion Route

- Exit Ohio Turnpike (I-80) East at Milepost 197.0
- Turn Left onto Limeridge Road South (0.3 mi.)
- Turn Left onto SR 303 East (10.6 mi.)
- Turn **Right** onto **SR 82 East** (0.2 mi.)
- Turn Right onto SR 534 South (2.2 mi.)
- Turn Left onto SR 5 East (1.2 mi.)
- Destination Ohio Turnpike Toll Plaza 209 (I-80) East is on the Right

Alternate Diversion Route

- Exit Ohio Turnpike (I-80) East at Milepost 197.0
- Turn Right onto Limeridge Road North (1.2 mi.)
- Turn Right onto Streeter Road East (2.0 mi.)
- Turn Left onto SR 700 North (2.6 mi.)
- Turn Right onto SR 82 East (13.7 mi.)
- Turn **Right** onto **SR 5 West** (2.4 mi.)
- Destination Ohio Turnpike Toll Plaza 209 (I-80) East is on the Right

- Diversion route is for passenger vehicle use only.
- Diversion route should be driven to make sure there are no obstructions, weather related issues, local detours, etc.
- Removal of entrapped commercial vehicles will depend on the expected duration of the closure.
- If Toll Plaza is unstaffed then consider staffing during diversion to reduce traffic queue / wait times.
- During a prolonged closure or major incident the County EMA may be able to provide water, blankets, gasoline, food, etc. for entrapped motorists.
- The County EMA may be able to provide four wheelers, generators, PCMBs, power tools, etc. to help manage and/or clear the incident area.

| Jurisdiction | Notes | |
|--|---|--|
| Highway Patrol | OSHP Turnpike Operations | |
| ODOT District | District 4 | |
| ODOT TMC | Central Office - Columbus | |
| City/\/illogo | Village of Garrettsville PD (only notify if Alternate Diversion is in effect) | |
| City/Village Village of Windham PD (only notify if Primary Diversion is in effect) | | |
| County Engineer | Portage County Engineer | |
| | Trumbull County Engineer | |
| County Chariff Trumbull County Sheriff | | |
| County Sheriff | Portage County Sheriff | |
| | Trumbull County EMA | |
| County EMA | Portage County EMA | |
| Township | N/A | |



| Gate Location | Direction | Description |
|---------------|-----------|---------------------------------|
| MP 197.0 | WB | Portage Service Plaza Back Gate |



- Access Gate Location
 - Primary Diversion Route
 - Alternate Diversion Route

Primary Diversion Route

- Exit Ohio Turnpike (I-80) West at Milepost 197.0
- Turn Left onto Limeridge Road South (0.3 mi.)
- Turn Right onto SR 303 West (2.5 mi.)
- Turn **Right** onto **SR 44 North** (0.5 mi.)
- Destination Ohio Turnpike Toll Plaza 193 (I-80) West is on the Left

Alternate Diversion Route

- Exit Ohio Turnpike (I-80) West at Milepost 197.0
- Turn **Right** onto **Limeridge Road North** (1.0 mi.)
- Turn Left onto Streeter Road West (2.6 mi.)
- Turn Left onto SR 44 South (0.5 mi.)
- Destination Ohio Turnpike Toll Plaza 193 (I-80) West is on the Right

Closure Notes

- Diversion route is for passenger vehicle use only.
- Diversion route should be driven to make sure there are no obstructions, weather related issues, local detours, etc.
- Removal of entrapped commercial vehicles will depend on the expected duration of the closure.
- If Toll Plaza is unstaffed then consider staffing during diversion to reduce traffic queue / wait times.
- During a prolonged closure or major incident the County EMA may be able to provide water, blankets, gasoline, food, etc. for entrapped motorists.
- The County EMA may be able to provide four wheelers, generators, PCMBs, power tools, etc. to help manage and/or clear the incident area.

Emergency Closure Notification List

| Jurisdiction | Notes |
|-----------------|---------------------------|
| Highway Patrol | OSHP Turnpike Operations |
| ODOTDistrict | District 4 |
| ODOT TMC | Central Office - Columbus |
| City/Village | N/A |
| County Engineer | Portage County Engineer |
| County Sheriff | Portage County Sheriff |
| County EMA | Portage County EMA |
| Township | N/A |



| Gate Location | Direction | Description |
|---------------|-----------|---|
| MP 198.5 | WB | Hiram Maintenance Building Access Drive |



- Access Gate Location
- Primary Diversion Route
- Alternate Diversion Route

Primary Diversion Route

- Exit Ohio Turnpike (I-80) West at Milepost 197.0
- Turn Right onto SR 700 South (0.5 mi.)
- Turn Right onto SR 303 West (3.6 mi.)
- Turn **Right** onto **SR 44 North** (0.5 mi.)
- Destination Ohio Turnpike Toll Plaza 193 (I-80) West is on the Left

Alternate Diversion Route

- Exit Ohio Turnpike (I-80) West at Milepost 197.0
- Turn Left onto SR 700 North (1.0 mi.)
- Turn Left onto Streeter Road West (3.7 mi.)
- Turn Left onto SR 44 South (0.5 mi.)
- Destination Ohio Turnpike Toll Plaza 193 (I-80) West is on the Right

Closure Notes

- Diversion route is for passenger vehicle use only.
- Diversion route should be driven to make sure there are no obstructions, weather related issues, local detours, etc.
- Removal of entrapped commercial vehicles will depend on the expected duration of the closure.
- If Toll Plaza is unstaffed then consider staffing during diversion to reduce traffic queue / wait times.
- During a prolonged closure or major incident the County EMA may be able to provide water, blankets, gasoline, food, etc. for entrapped motorists.
- The County EMA may be able to provide four wheelers, generators, PCMBs, power tools, etc. to help manage and/or clear the incident area.

Emergency Closure Notification List

| Jurisdiction | Notes |
|-----------------|---------------------------|
| Highway Patrol | OSHP Turnpike Operations |
| ODOTDistrict | District 4 |
| ODOT TMC | Central Office - Columbus |
| City/Village | N/A |
| County Engineer | Portage County Engineer |
| County Sheriff | Portage County Sheriff |
| County EMA | Portage County EMA |
| Township | N/A |



OTIC Access Gate Diversion Route I-80 Eastbound MP 198.6

General Play Information

| Gate Location | Direction | Description |
|---------------|-----------|---|
| MP 198.6 | EB | Hiram Maintenance Building Access Drive |



•

Access Gate Location Primary Diversion Route

Alternate Diversion Route

Primary Diversion Route

- Exit Ohio Turnpike (I-80) East at Milepost 198.6
- Turn Left onto SR 700 South (0.4 mi.)
- Turn Left onto SR 303 East (8.9 mi.)
- Turn **Right** onto **SR 82 East** (0.2 mi.)
- Turn Right onto SR 534 South (2.2 mi.)
- Turn Left onto SR 5 East (1.2 mi.)
- Destination Ohio Turnpike Toll Plaza 209 (I-80) East is on the Right

Alternate Diversion Route

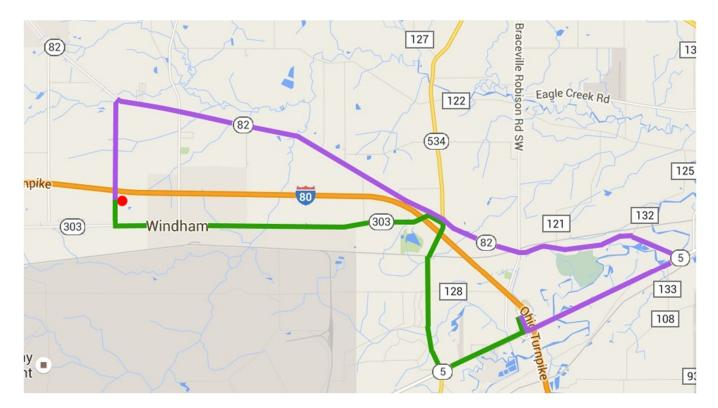
- Exit Ohio Turnpike (I-80) East at Milepost 198.6
- Turn Right onto SR 700 North (3.8 mi.)
- Turn **Right** onto **SR 82 East** (13.7 mi.)
- Turn **Right** onto **SR 5 West** (2.4 mi.)
- Destination Ohio Turnpike Toll Plaza 209 (I-80) East is on the Right

- Diversion route is for passenger vehicle use only.
- Diversion route should be driven to make sure there are no obstructions, weather related issues, local detours, etc.
- Removal of entrapped commercial vehicles will depend on the expected duration of the closure.
- If Toll Plaza is unstaffed then consider staffing during diversion to reduce traffic queue / wait times.
- During a prolonged closure or major incident the County EMA may be able to provide water, blankets, gasoline, food, etc. for entrapped motorists.
- The County EMA may be able to provide four wheelers, generators, PCMBs, power tools, etc. to help manage and/or clear the incident area.

| Jurisdiction | Notes | |
|--|---|--|
| Highway Patrol | OSHP Turnpike Operations | |
| ODOT District | District 4 | |
| ODOT TMC | Central Office - Columbus | |
| City/\/illogo | Village of Garrettsville PD (only notify if Alternate Diversion is in effect) | |
| City/Village Village of Windham PD (only notify if Primary Diversion is in effect) | | |
| County Engineer | Portage County Engineer | |
| | Trumbull County Engineer | |
| County Chariff Trumbull County Sheriff | | |
| County Sheriff | Portage County Sheriff | |
| | Trumbull County EMA | |
| County EMA | Portage County EMA | |
| Township | N/A | |



| Gate Location | Direction | Description |
|---------------|-----------|--------------------------|
| MP 202.8 | EB | Bryant Road Access Drive |



- Access Gate Location
- Primary Diversion Route
- Alternate Diversion Route

Primary Diversion Route

- Exit Ohio Turnpike (I-80) East at Milepost 202.8
- Turn Left onto Bryant Road South (0.5 mi.)
- Turn Left onto SR 303 East (4.6 mi.)
- Turn **Right** onto **SR 82 East** (0.2 mi.)
- Turn Right onto SR 534 South (2.2 mi.)
- Turn Left onto SR 5 East (1.2 mi.)
- Destination Ohio Turnpike Toll Plaza 209 (I-80) East is on the Right

Alternate Diversion Route

- Exit Ohio Turnpike (I-80) East at Milepost 202.8
- Turn Right onto Bryant Road North (1.4 mi.)
- Turn **Right** onto **SR 82 East** (8.7 mi.)
- Turn **Right** onto **SR 5 West** (2.4 mi.)
- Destination Ohio Turnpike Toll Plaza 209 (I-80) East is on the Right

- Diversion route is for passenger vehicle use only.
- Diversion route should be driven to make sure there are no obstructions, weather related issues, local detours, etc.
- Removal of entrapped commercial vehicles will depend on the expected duration of the closure.
- If Toll Plaza is unstaffed then consider staffing during diversion to reduce traffic queue / wait times.
- During a prolonged closure or major incident the County EMA may be able to provide water, blankets, gasoline, food, etc. for entrapped motorists.
- The County EMA may be able to provide four wheelers, generators, PCMBs, power tools, etc. to help manage and/or clear the incident area.

| Jurisdiction | Notes | |
|---|--|--|
| Highway Patrol | OSHP Turnpike Operations | |
| ODOTDistrict | District 4 | |
| ODOT TMC | Central Office - Columbus | |
| City/Village | illage Village of Windham PD (only notify if Primary Diversion is in effect) | |
| County Engineer | Portage County Engineer | |
| County Engineer | Trumbull County Engineer | |
| County Shariff | Trumbull County Sheriff | |
| County Sheriff | Portage County Sheriff | |
| | Trumbull County EMA | |
| County EMA | Portage County EMA | |
| Township | N/A | |
| Pofer to Appendix B for contact information | | |



| Gate Location | Direction | Description |
|---------------|-----------|--------------------------|
| MP 202.8 | WB | Bryant Road Access Drive |



- Access Gate Location
 - Primary Diversion Route
 - Alternate Diversion Route

Primary Diversion Route

- Exit Ohio Turnpike (I-80) West at Milepost 197.0
- Turn Left onto Bryant Road South (0.5 mi.)
- Turn Right onto SR 303 West (8.6 mi.)
- Turn **Right** onto **SR 44 North** (0.5 mi.)
- Destination Ohio Turnpike Toll Plaza 193 (I-80) West is on the Left

Alternate Diversion Route

- Exit Ohio Turnpike (I-80) West at Milepost 197.0
- Turn **Right** onto **Bryant Road North** (1.4 mi.)
- Turn Left onto SR 82 West (5.9 mi.)
- Turn Left onto SR 700 South (2.8 mi.)
- Turn Left onto Streeter Road West (3.7 mi.)
- Turn Left onto SR 44 South (0.5 mi.)
- Destination Ohio Turnpike Toll Plaza 193 (I-80) West is on the Right

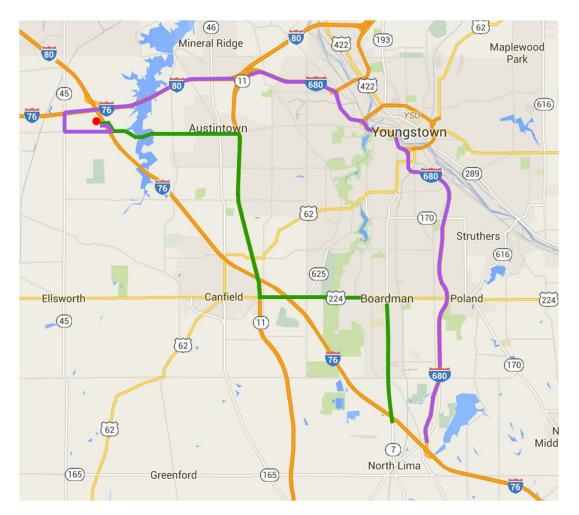
- Diversion route is for passenger vehicle use only.
- Diversion route should be driven to make sure there are no obstructions, weather related issues, local detours, etc.
- Removal of entrapped commercial vehicles will depend on the expected duration of the closure.
- If Toll Plaza is unstaffed then consider staffing during diversion to reduce traffic queue / wait times.
- During a prolonged closure or major incident the County EMA may be able to provide water, blankets, gasoline, food, etc. for entrapped motorists.
- The County EMA may be able to provide four wheelers, generators, PCMBs, power tools, etc. to help manage and/or clear the incident area.

| Jurisdiction | Notes | | |
|--|---|--|--|
| Highway Patrol | OSHP Turnpike Operations | | |
| ODOT District 4 | | | |
| ODOT TMC | Central Office - Columbus | | |
| City/Village Village of Garrettsville PD (only notify if Alternate Diversion is in effect) | | | |
| County Engineer | County Engineer Portage County Engineer | | |
| County Sheriff | County Sheriff Portage County Sheriff | | |
| County EMA | County EMA Portage County EMA | | |
| Township | N/A | | |



OTIC Access Gate Diversion Route I-76 Eastbound MP 219.4

| Gate Location | Direction | Description |
|---------------|-----------|--|
| MP 219.4 | EB | Mahoning Avenue Access Drive (Salt Dome) |



- Access Gate Location
 - Primary Diversion Route
- Alternate Diversion Route

Primary Diversion Route

- Exit Ohio Turnpike (I-76) East at Milepost 219.4
- Take Ramp to County Road 18 East (3.8 mi.)
- Take Ramp to SR 11 South (5.1 mi.)
- Take Exit 34 to US 224 East (3.9 mi.)
- Turn Right onto SR 7 South (3.9 mi.)
- Destination Ohio Turnpike Toll Plaza 232 (I-76) East is on the Right

Alternate Diversion Route

- Exit Ohio Turnpike (I-76) East at Milepost 219.4
- Take Ramp to County Road 18 West (3.0 mi.)
- Turn Right onto North Bailey Road North (0.5 mi.)
- Take Ramp to I-76 East (2.8 mi.)
- Continue onto I-80 East (3.8 mi.)
- Take Exit 224B to I-680 East (16.6 mi.)
- Destination Ohio Turnpike Toll Plaza 234 (I-76) East is Straight Ahead

- Diversion route is for passenger vehicle use only.
- Diversion route should be driven to make sure there are no obstructions, weather related issues, local detours, etc.
- Removal of entrapped commercial vehicles will depend on the expected duration of the closure.
- If Toll Plaza is unstaffed then consider staffing during diversion to reduce traffic queue / wait times.
- During a prolonged closure or major incident the County EMA may be able to provide water, blankets, gasoline, food, etc. for entrapped motorists.
- The County EMA may be able to provide four wheelers, generators, PCMBs, power tools, etc. to help manage and/or clear the incident area.

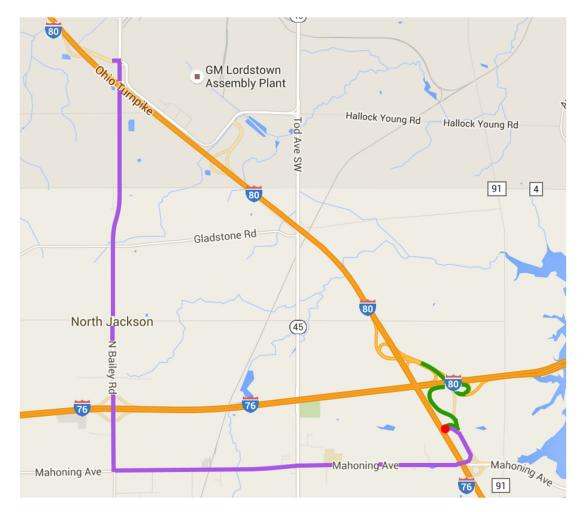
| Jurisdiction | Notes |
|-----------------|---------------------------|
| Highway Patrol | OSHP Turnpike Operations |
| ODOTDistrict | District 4 |
| ODOT TMC | Central Office - Columbus |
| City/Village | Canfield PD |
| County Engineer | Mahoning County Engineer |
| County Sheriff | Mahoning County Sheriff |
| County EMA | Mahoning County EMA |
| Township | Austintown Township PD |
| Township | Boardman PD |



OTIC Access Gate Diversion Route I-76 Westbound MP 219.4

General Play Information

| Gate Location | Direction | Description |
|---------------|-----------|------------------------------|
| MP 219.4 | WB | Mahoning Avenue Access Drive |



- Access Gate Location
 - Primary Diversion Route
- Alternate Diversion Route

Primary Diversion Route

- Exit Ohio Turnpike (I-76) West at Milepost 219.4
- U-turn on Mahoning Avenue Ramp to Toll Plaza 218 (1.2 mi.)
- Destination Ohio Turnpike Toll Plaza 218 (I-80) West is Straight Ahead

Alternate Diversion Route

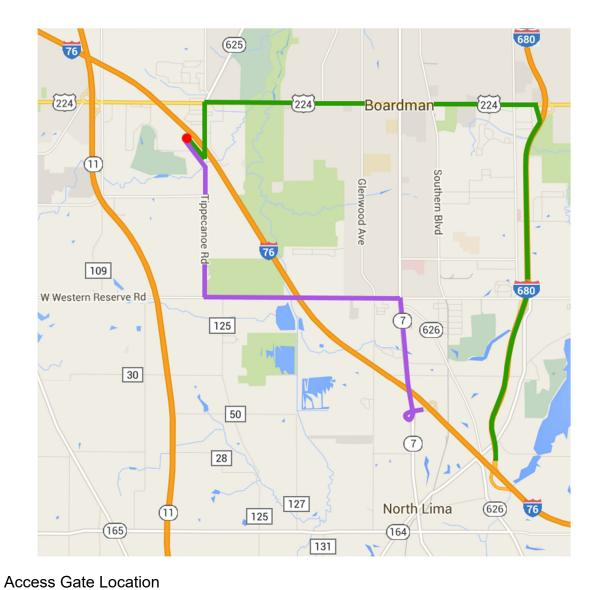
- Exit Ohio Turnpike (I-76) West at Milepost 219.4
- Take Ramp to County Road 18 West (3.0 mi.)
- Turn Right onto North Bailey Road North (3.8 mi.)
- Destination Ohio Turnpike Toll Plaza 215 (I-80) West is on the Left

- Diversion route is for passenger vehicle use only.
- Diversion route should be driven to make sure there are no obstructions, weather related issues, local detours, etc.
- Removal of entrapped commercial vehicles will depend on the expected duration of the closure.
- If Toll Plaza is unstaffed then consider staffing during diversion to reduce traffic queue / wait times.
- During a prolonged closure or major incident the County EMA may be able to provide water, blankets, gasoline, food, etc. for entrapped motorists.
- The County EMA may be able to provide four wheelers, generators, PCMBs, power tools, etc. to help manage and/or clear the incident area.

| Notes |
|--|
| OSHP Turnpike Operations |
| District 4 |
| Central Office - Columbus |
| Village of Lordstown PD (only notify if Alternate Diversion is in effect) |
| Mahoning County Engineer |
| Trumbull County Engineer (only notify if Alternate Diversion is in effect) |
| Mahoning County Sheriff |
| Trumbull County Sheriff (only notify if Alternate Diversion is in effect) |
| Mahoning County EMA |
| Trumbull County EMA (only notify if Alternate Diversion is in effect) |
| N/A |
| |



| Gate Locatio | on Direction | Description |
|--------------|--------------|--|
| MP 228.1 | EB | Canfield Maintenance Building Access Drive |



Primary Diversion Route

- Alternate Diversion Route
- Alternate Diversion Route

Primary Diversion Route

- Exit Ohio Turnpike (I-76) East at Milepost 228.1
- Turn Left onto Tippecanoe Road North (0.6 mi.)
- Turn **Right** onto **US 224 East** (4.3 mi.)
- Take **Ramp** to **I-680 South** (4.4 mi.)
- Destination Ohio Turnpike Toll Plaza 234 (I-76) East is Straight Ahead

Alternate Diversion Route

- Exit Ohio Turnpike (I-76) East at Milepost 228.1
- Turn **Right** onto **Tippecanoe Road South** (1.9 mi.)
- Turn Left onto Western Reserve Road East (2.6 mi.)
- Turn **Right** onto **SR 7 South** (1.4 mi.)
- Destination Ohio Turnpike Toll Plaza 232 (I-76) East is on the Right

- Diversion route is for passenger vehicle use only.
- Diversion route should be driven to make sure there are no obstructions, weather related issues, local detours, etc.
- Removal of entrapped commercial vehicles will depend on the expected duration of the closure.
- If Toll Plaza is unstaffed then consider staffing during diversion to reduce traffic queue / wait times.
- During a prolonged closure or major incident the County EMA may be able to provide water, blankets, gasoline, food, etc. for entrapped motorists.
- The County EMA may be able to provide four wheelers, generators, PCMBs, power tools, etc. to help manage and/or clear the incident area.

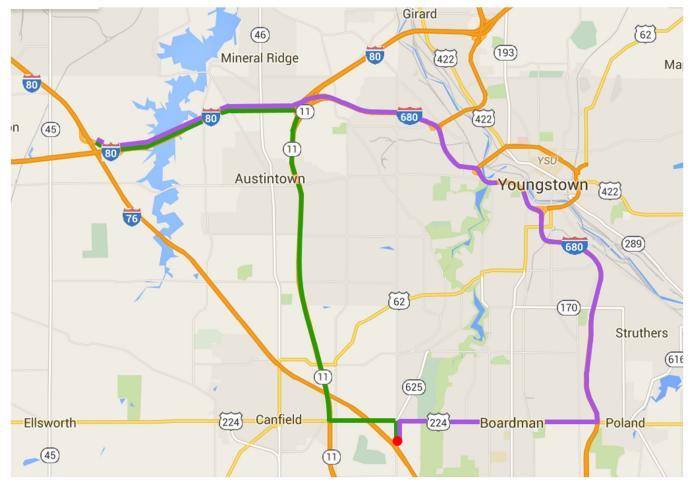
| Jurisdiction | Notes |
|-----------------|---------------------------|
| Highway Patrol | OSHP Turnpike Operations |
| ODOTDistrict | District 4 |
| ODOT TMC | Central Office - Columbus |
| City/Village | Canfield PD |
| County Engineer | Mahoning County Engineer |
| County Sheriff | Mahoning County Sheriff |
| County EMA | Mahoning County EMA |
| Township | Austintown Township PD |
| Township | Boardman PD |



OTIC Access Gate Diversion Route I-76 Westbound MP 228.2

General Play Information

| Gate Location | Direction | Description |
|---------------|-----------|--|
| MP 228.2 | WB | Canfield Maintenance Building Access Drive |



Access Gate Location

- Primary Diversion Route
- Alternate Diversion Route

Primary Diversion Route

- Exit Ohio Turnpike (I-80) West at Milepost 228.1
- Turn Left onto Tippecanoe Road North (0.6 mi.)
- Turn Right onto US 224 East (4.3 mi.)
- Take **Ramp** to **I-680 North** (11.8 mi.)
- Continue onto I-80 West (3.8 mi.)
- Destination Ohio Turnpike Toll Plaza 218 (I-80) West is on the Right

Alternate Diversion Route

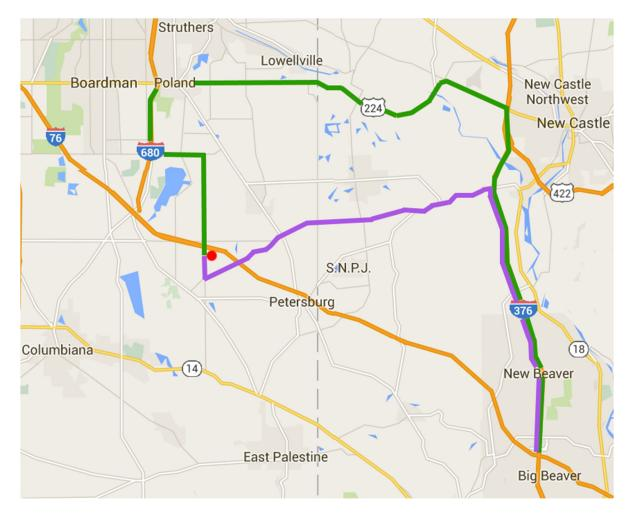
- Exit Ohio Turnpike (I-80) West at Milepost 228.1
- Turn Left onto Tippecanoe Road North (0.6 mi.)
- Turn Left onto US 224 West (1.5 mi.)
- Take **Ramp** to **SR 11 North** (6.7 mi.)
- Keep Left and take Ramp to I-80 West (3.8 mi.)
- Destination Ohio Turnpike Toll Plaza 218 (I-80) West is on the Right

- Diversion route is for passenger vehicle use only.
- Diversion route should be driven to make sure there are no obstructions, weather related issues, local detours, etc.
- Removal of entrapped commercial vehicles will depend on the expected duration of the closure.
- If Toll Plaza is unstaffed then consider staffing during diversion to reduce traffic queue / wait times.
- During a prolonged closure or major incident the County EMA may be able to provide water, blankets, gasoline, food, etc. for entrapped motorists.
- The County EMA may be able to provide four wheelers, generators, PCMBs, power tools, etc. to help manage and/or clear the incident area.

| Jurisdiction | Notes |
|-----------------|---------------------------|
| Highway Patrol | OSHP Turnpike Operations |
| ODOT District | District 4 |
| ODOT TMC | Central Office - Columbus |
| City/Village | Canfield PD |
| County Engineer | Mahoning County Engineer |
| County Sheriff | Mahoning County Sheriff |
| County EMA | Mahoning County EMA |
| Township | Boardman PD |



| G | Sate Location | Direction | Description |
|---|---------------|-----------|---------------------------------------|
| | MP 237.2 | EB | Glacier Hills Service Plaza Back Gate |



Access Gate Location

Primary Diversion Route

Alternate Diversion Route

Primary Diversion Route

- Exit Ohio Turnpike (I-76) East at Milepost 237.2
- Turn Right onto Beard Road North (3.6 mi.)
- Turn Left onto E Western Reserve Road West (1.7 mi.)
- Take Ramp to I-680 North (2.5 mi.)
- Take Exit 11 to US 224 East (0.2 mi.)
- Turn Right onto US 224 East (14.8 mi.)
- Take Ramp to I-376 South (12.3 mi.)
- Take Exit 26 to Pennsylvania Turnpike Toll Plaza (I-76) East

Alternate Diversion Route

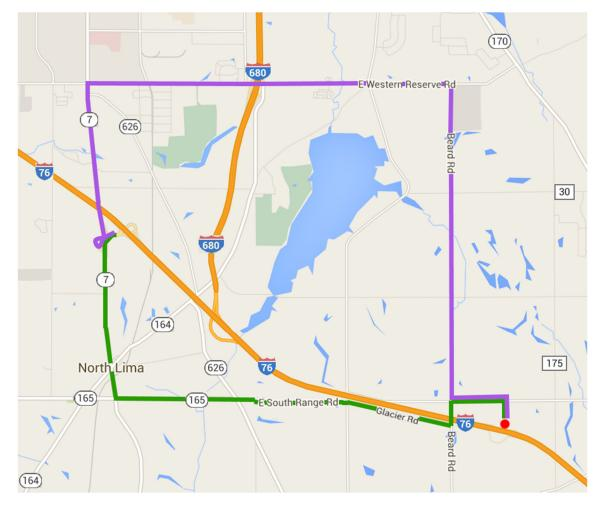
- Exit Ohio Turnpike (I-76) East at Milepost 237.2
- Turn Left onto Beard Road South (0.8 mi.)
- Turn Left onto Columbiana Road East (10.9 mi.)
- Take Ramp to I-376 South (9.4 mi.)
- Take Exit 26 to Pennsylvania Turnpike Toll Plaza (I-76) East

- Diversion route is for passenger vehicle use only.
- Diversion route should be driven to make sure there are no obstructions, weather related issues, local detours, etc.
- Removal of entrapped commercial vehicles will depend on the expected duration of the closure.
- If Toll Plaza is unstaffed then consider staffing during diversion to reduce traffic queue / wait times.
- During a prolonged closure or major incident the County EMA may be able to provide water, blankets, gasoline, food, etc. for entrapped motorists.
- The County EMA may be able to provide four wheelers, generators, PCMBs, power tools, etc. to help manage and/or clear the incident area.

| Jurisdiction | Notes |
|------------------|--|
| | OSHP Turnpike Operations |
| Highway Patrol | Pennsylvania State Police Troop D |
| | Penna Turnpike State Police |
| ODOT District | District 4 |
| PennDOT District | District 11 |
| ODOT TMC | Central Office - Columbus |
| PennaTP TMC | |
| PennDOT TMC | PennDOT Western Regional Traffic Management Center |
| City/Village | Poland PD |
| County Engineer | Mahoning County Engineer |
| County Sheriff | Mahoning County Sheriff |
| County EMA | Mahoning County EMA |
| Township | N/A |



| Gate Location | Direction | Description |
|---------------|-----------|---|
| MP 237.2 | WB | Mahoning Valley Service Plaza Back Gate |



Access Gate Location

- Primary Diversion Route
- Alternate Diversion Route

Primary Diversion Route

- Exit Ohio Turnpike (I-76) West at Milepost 237.2
- Turn Left onto E South Range Road West (0.5 mi.)
- Turn Left onto Beard Road South (0.2 mi.)
- Turn **Right** onto **Glacier Road West** (3.3 mi.)
- Turn **Right** onto **SR 7 North** (1.4 mi.)
- Destination Ohio Turnpike Toll Plaza 232 (I-76) West is on the Right

Alternate Diversion Route

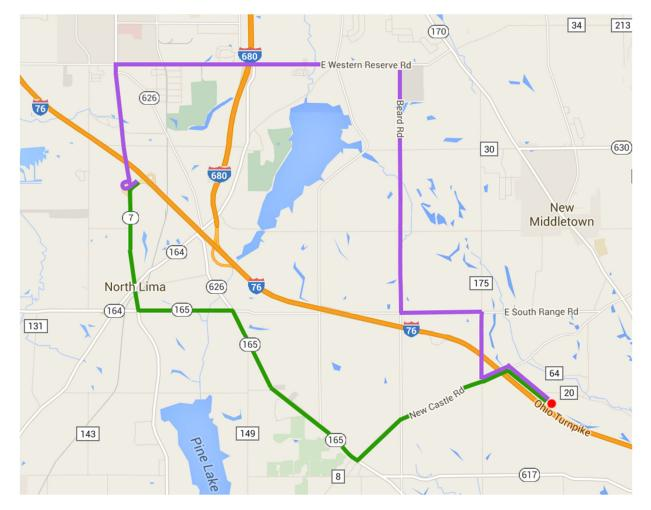
- Exit Ohio Turnpike (I-76) West at Milepost 237.2
- Turn Left onto E South Range Road West (0.5 mi.)
- Turn **Right** onto **Beard Road North** (3.1 mi.)
- Turn Left onto E Western Reserve Road West (3.5 mi.)
- Turn Left onto SR 7 South (1.3 mi.)
- Destination Ohio Turnpike Toll Plaza 232 (I-76) West is on the Right

- Diversion route is for passenger vehicle use only.
- Diversion route should be driven to make sure there are no obstructions, weather related issues, local detours, etc.
- Removal of entrapped commercial vehicles will depend on the expected duration of the closure.
- If Toll Plaza is unstaffed then consider staffing during diversion to reduce traffic queue / wait times.
- During a prolonged closure or major incident the County EMA may be able to provide water, blankets, gasoline, food, etc. for entrapped motorists.
- The County EMA may be able to provide four wheelers, generators, PCMBs, power tools, etc. to help manage and/or clear the incident area.

| Jurisdiction | Notes |
|-----------------|--|
| Highway Patrol | OSHP Turnpike Operations |
| ODOT District | District 4 |
| ODOT TMC | Central Office - Columbus |
| City/Village | N/A |
| County Engineer | Mahoning County Engineer |
| County Sheriff | Mahoning County Sheriff |
| County EMA | Mahoning County EMA |
| Township | Beaver Township PD (only notify if Primary Diversion is in effect) |
| Township | Boardman PD (only notify if Alternate Diversion is in effect) |



| Gate Location | Direction | Description |
|---------------|-----------|--------------------|
| MP 239.0 | WB | Eastgate Back Gate |



Access Gate Location

- Primary Diversion Route
- Alternate Diversion Route

Primary Diversion Route

- Exit Ohio Turnpike (I-76) West at Milepost 239.0
- Turn Left onto E Pine Lake Road West (0.4 mi.)
- Turn Left onto New Castle Road West (2.1 mi.)
- Turn Right onto SR 165 West (2.5 mi.)
- Turn Left onto SR 165 West (1.2 mi.)
- Turn Right onto SR 7 North (1.4 mi.)
- Destination Ohio Turnpike Toll Plaza 232 (I-76) West is on the Right

Alternate Diversion Route

- Exit Ohio Turnpike (I-76) West at Milepost 239.0
- Turn Left onto E Pine Lake Road West (0.4 mi.)
- Turn Left onto New Castle Road West (0.3 mi.)
- Turn **Right** onto **Unity Road North** (0.9 mi.)
- Turn Left onto E South Range Road West (1.0 mi.)
- Turn **Right** onto **Beard Road North** (3.1 mi.)
- Turn Left onto E Western Reserve Road West (3.5 mi.)
- Turn Left onto SR 7 South (1.3 mi.)
- Destination Ohio Turnpike Toll Plaza 232 (I-76) West is on the Right

- Diversion route is for passenger vehicle use only.
- Diversion route should be driven to make sure there are no obstructions, weather related issues, local detours, etc.
- Removal of entrapped commercial vehicles will depend on the expected duration of the closure.
- If Toll Plaza is unstaffed then consider staffing during diversion to reduce traffic queue / wait times.
- During a prolonged closure or major incident the County EMA may be able to provide water, blankets, gasoline, food, etc. for entrapped motorists.
- The County EMA may be able to provide four wheelers, generators, PCMBs, power tools, etc. to help manage and/or clear the incident area.

| Jurisdiction | Notes |
|-----------------|--|
| Highway Patrol | OSHP Turnpike Operations |
| ODOT District | District 4 |
| ODOT TMC | Central Office - Columbus |
| City/Village | N/A |
| County Engineer | Mahoning County Engineer |
| County Sheriff | Mahoning County Sheriff |
| County EMA | Mahoning County EMA |
| Township | Beaver Township PD (only notify if Primary Diversion is in effect) |
| | Boardman PD (only notify if Alternate Diversion is in effect) |